# GEOGRAPHY OF COASTAL ZONE MANAGEMENT With Examples From Gujarat Coast

Dissertation submitted to the Jawaharlal Nehru University in partial fulfilment of the requirements for the award of the Degree of MASTER OF PHILOSOPHY

**BIJAY KUMAR** 



POLITICAL GEOGRAPHY DIVISION CENTRE FOR INTERNATIONAL POLITICS ORGANISATION & DISARMAMENT SCHOOL OF INTERNATIONAL STUDIES JAWAHARLAL NEHRU UNIVERSITY NEW DELHI 1989

# 910.9146095475 K9602 G2



DISS 910.9146095475 K9602 Ge TH3085

Ĺ



# जवाहरलाल नेहरु विश्वविद्यालय JAWAHARLAL NEHRU UNIVERSITY NEW DELHI - 110067

CIPOD/SIS/JNU/

Date:

CERTIFICATE

Certified that the dissertation entitled "GEOGRAPHY OF COASTAL ZONE MANAGEMENT WITH EXAMPLES FROM GUJARAT COAST" submitted by Bijay Kumar in fulfilment of nine credits out of total requirements of twenty-four credits for the award of the degree of MASTER OF PHILOSOPHY (M. Phil) of this University, is his Original work and may be placed before the examiners for evaluation. This dissertation has not been submitted for the award of any other degree of this University or of any other University.

LS.C. GANGALJ 03 7/89 Chairperson 7/89

QC ka

[R.C. SHARMA] Supervisor

GRAM : JAYENU TEL. : 667676, 667557 TELEX : 031-73167 JNU IN

CONTENTS

#### PAGES

	ACKNOWLEDGEMENT	Ι
	LIST OF MAPS	II .
	LIST OF TABLES	III - IV
CHAPTER - I	INTRODUCTION	1 - 6
Chapter - II	TRENDS IN COASTAL, ZONE HANAGEMENT STUDY : A REVIEW	7 - 24
CHAPTER - III	INDIA'S COASTAL ZONE AND REGIONALISATION	<b>25 -</b> 47
CHAPTER - IV	RESOURCE INVENTORY OF INDIAN COASTAL ZONE	<b>48</b> - 31
CHAPTER – V	COMPONENTS OF COASTAL ZONE Development and management	<b>82 - 10</b> 6
CHAPTER - VI	GUJARAT COASTAL ZONE : CHARACTERISTICS & PROBLEMS	107- 143
CHAPTER - VII	CONCLUSION	144- 151
	BIBLIOGRAPHY	152- 158

,

•

\*

#### ACKNOWLEDGEMENT

Here, I take the privilege to express my gratitude to those who in various ways, have extended their help in the completion of this dissertation.

First of all it is a great honour for me to express my sincere thanks to Professor R.C. Sharma, my supervisor. His proper encouragement and valuable suggestions inspired me a lot and without which this work would not have seen the light of the day.

I owe my gratitude to the Librarian, Department of Environment and Wild life, Government of India. My sincere thanks, are also to the staff of Gujarat Information Centre.

I would be feeling guilty, if I forget to express my thacks to my freinds Balram, Birendra, Ravi, Ram Kumar, Anil and Prakash (all from JNU) for their constant help and encouragement.

Last but not the least is the contribution of Mr. Jaideep & Paramjeet who took pains in typing my manuscript.

bijng hur

Date:

i

# LIST OF MAPS

MAP, NO.	<b>Τ</b> ΙΤΓ.Ε
۱.	Continental Shelf.
2.	Geology of Coastal Region.
3.	Evidence of Subsidence.
4.	Shoreline Classification.
5.	Coastal Types.
6.	Gujarat, Administrative Divisions.
7.	Gujarat, Geology.
8.	Gujarat, Fishing Centres & Fish Production.
ġ.	Gujarat, Ports.
10.	Gujarat, Saline and Alkaline Areas.

.

i i

.

e

r

.

# LIST OF TABLES

Sr. No.	Title	Pages
1.	Fish production	51
2.	Distribution of the marine fishing population in coastal states of India	52
<u>у</u> .	Pelagic and demersal fish catch in coastal states of India.	57
4.	Area of brackish water and esturies	63
۲.	Area under brakish water and cultivation in coastal states of India.	65
б.	Annual yield of marine algae from different countries as a percentage of total world production	67
7.	Total seaweed landings in India	68
8.	Crude oil production	76
9.	Exploration and production of crude oil and natural gas	<b>7</b> °
10.	Situation of waste water genera- tion, collection and disposal in coastal cities and towns	87
11.	Statewise distribution of constal cities and towns	88
12.	Marine and inland fish production	120
t 3.	Fish production in Gujarat State: in main coastal districts	121
t4.	Fish production in the coastal districts of Gujarat state	122

.

15.	Districtwise coverage of Talukas, fishing villages and towns in Gujarat coast	124
16.	Districtwise fishing population and workers in main coastal districts of Gujarat	126
17.	Traffic handled at ports in Gujarat state	129
18.	Traffic handled by intermediate and minor ports in Gujarat	1 2
19.	Foreign and coastal traffic at Gujarat port	t 34
20.	Districtwise number of problem villages identified in Gujarat coast	138

.

.

.

j v

,

CHAPTER I

.

•

# INTRODUCTION

•

#### CHAPTER 1

1

#### INTRODUCTION

The coastal zone is a vital national resource area which is often beset by special interests and conflicts coastal zone management presents a unified approach designed  $t_{ij}$ clarify the issues and problems for those who elther contribute to the managment function or benefit from it. Coastal zone management is an indispensable reference for all those concerned with the planning and use of this important geographical area, as this is the staging ground for use of marine resources. These problems stem from the multiple use 0f the coastal resources. Viewing as a geographer this coastal zone is a geographical conpact. It's predominant physical charactristic is the shoreline where land sea and join to form a triple interface. It is a continuum of alr Each is characterized by its own geogrophical region. pattern of economic social and political activities, which related to the distribution and availability of resources.

The present interest in the coastal zone is based on the that 80% of the marine food resources fact are available within this region. The next important economic aspect i s that the sea bed in this zone could be a potential ground for pebblium and natural gas and other minerals. The third economic aspect of the shelf region is it being the source region for sand and gravel. The fourth and new aspect 15 marketing beaches along the coast as tourist spots and recretion grounds.

The many and divert human activities involved in the use of the coastal zone constitute imposing, excessive, រពាជា competitive demands on the limited resources. Therefore they often critically affect regional ecological systems. It 1s essential that we sufficiently understand the threatened ecology as to determine what level of man's intervantion can tolerated without destabilizing vital systems. be Society has been ready to accept the environmental costs of economic benefits to a point. In recent years, however, it has become evident that environmental values have been destroyed out of proportion to the economic advantages derived from resource exploitation. For example, offshore drilling for oil and refining and transportation of petrolium products municipal and industrial effluents etc pose new threats to the coastal anvironment. For clear understanding one can take the case o f Indian coast. The vast coastal zone of India is being utilized for the development of ports and harbours, fishries, beach resorts, land reclamation, location of shorebased industrial complexes, human settlement, agriculture, disposal The coastal states of India are presently of wastes etc. confronted with the problems of coastal erosion. Pollution estuaries and nearshore waters is becoming a serious in problem requiring scientifc solution. Due to the increase in population and industrialization the importance of coastal resource and its proper management has become important.

The main purpose of this study is firstly to indicate a national approach to regional management of the coastal zone

and to identify management's problem. Secondly to describe a rationale for planning that supports inovation by management, provides the optimal utilization of resources, and relate regional plane to national policy. Thirdly to provide an overview of the structure of the goals for multiple and consurvative use of coatal resources. And lastly to describe the management problem of conflecting goals.

Thus the coastal zone is subjected to multiple use leading thereby to conflicting demands for the exploitation of the various coastal resources by different interest groups and agencies. There is consequently a need for a comprehensive national policy and guidelines with requisite enforcing powers for managing the various coastal development activities in India.

In the present study a general geographical approach is being adhered to. All the survey and the problems have been seen with geographical point of view. That is why in the study of coastal zone such factors are being discussed intensively. Details are being interpreted with the available data and informations. It has been found that only developed contries are having lots of programme and Iniciatives of the coastal zone management. Among the third world countries, although problem is severe but a little progress is being made in this regard as yet. The present study mainly emphesis on Indian coastal zone and a case study Gujarat coast. First chapter sets the tone from by introducing concepts and chapter second deals with review of

the literature on coastal zone management. Here history οf the coastal study have been described first. For this а regional approach have been followed. A historical developmental sketch has been drawn for the countries having better coastal zone management programme and policy like the U.S.A. France, The U.S.S.R. Great Britain etc. After that some literature on coastal zone management put forth by different scholars have been discussed. These scholar suggested various tools and techniques of the coastal zone management. The y pointed out the critical environmental threat, coastal water pollution, decreasing quality and quantity of coastal resources and some other problems related to geography and geology of the coastal zone. Some have suggested the better management scheme.

Chapter third is about geography of India's coastal zone regionalization. Here firstly a regionalization schem and been described on the basis of dlfferent geographers has In classification special imphesis has been paid only view. coastal zone of India because we are taking into the on general only the coastal region. After that a account geography of coastal zone has been written. Proceeding with the geographical approach knoledge of geography of the said very much needed. That is why geographical is region defination of coast and coastal zone, topography, geology, and relief, etc have been discussed. Along with structure these the coastal erosionment and coast classification got special attention.

After knowing the geography we proceded in the fourth chapter on the resosurces of the zone. Here а possible inventary has been made with the help of resource above geographical discription. Firstly importance of coastal resources has been pointed out after that a classification for intensive study. has also been made It has been classified as living and non-living resources. Fishing, mericulture, aquaculture etc have been discussed becase for developing states like India these coastal resosurces have important position in relation to others. Non-living resources have been classified under three heads like Terrigenous, Biogeonous and Chemogenous deposits. Each has been discussed seprately. Exept these a discription has also been made about oil, natural gas and energy resources which are said to be the axil of the modern industrilised era.

Chapter fifth is exactly about problems management and development of the coastal zone with special refrence to India. Firstly various coastal problems have been pointed out. Afther that discription of exiting management programmes and policies regarding development of coastal resources and pollution control have been made. Some humble suggestions have also been put forth to deal with the serious coastal pollution and degradition of coastal environment.

Chapter sixth deals with special refrence to Gujarat coast. Here discription has been made with viewing all parameters which have been looked into previous chapters. Starting with some special geographical & geological aspects

of the Gujarat coast, it has been classified on the basis of the nature of coasts. After that a brief resource **inventary** has been discussed. Although there are lots of coastal activities of Indian coastal zone but here some most important activities which are found in Gujarat coast have been discussed like Coastal fishing, Port management enviromental pollution and identification and understanding about other economic activities .

This chapter is being followed by conclusion showing summary of what is being discussed and pinpointing the issues and suggestion for future planning, monitoring of development activities and future uses etc. The present study is primarly based on the secondary data and information only. Field work is not possible as well as essential at this moment as their study is basically exploratory in character.

CHAPTER II

TRENDS IN COASTAL ZONE MANAGEMENT STUDY: A REVIEW

.

#### Chapter 11

### Trends in Coastal Zone Management Study: A Review

The study of coasts and coastal zone has been taking place since long back but under different chapter and contexts. So many papers on particular aspects of coastal morphology and regional discriptions of many areas of coast were published by European and American authors in the modern classical time. Since long back study of the dynamics and morphlogy of coastal zone followed various trends within the framework of several branches of Science and Technology. One such trend is to be found in the work of Leonardo Da Vinchi fifteenth century. His work deals with the study of in. natural condition with a view to the selection of sites for the construction of ports and ship canals and assitance in thier planning. Subsequently coast defences become a part of French scientists Lanblaride (1789) the subject. and Env (1831) and Italian Cialdi (1866) and Cronaglia (1889) studied many processes in the context of the dynamics of the coastal Longinov (1959) has recently published a historical zone. review of this resourch.

By the beginning of the ninteenth century a number of empirical laws had been established concerning -

 The depth and strength of wave action on the seabed and coast.

2. The coast and constructional fectures on it.

3. The movement of material along the coat.

addition to direct observation, there was a In great development of model experiments in wave tanks. Many conclusion of practical importance were derived from those expriments, but they did not and could not make anv contribution to the general theory of coast development. could not be elaborated in isolation from the This specific natural material of the coastal zone as a whole and from geographic comparisons of different districts.

An other trend is to be found in the work of hydrographers, who studied coasts purposes for the of navigation , the complication of sailing directions and navigational charts. Work of this type was widely developed in Russia in the eighteenth century. Outstanding Russian hydrographers, including Litke and Bellingshausen often showed Interest in the origin of the coasts that they The genetic view in the description of coasts had described. not, however, developed at that time and it is only recently available sailing direction and maps have been subjected tэ analysis and critical evaluation. Among other scientist, major geologits including Lyell (1830) and Elie de Beaumont (1845) paid great attention to the work of the sea along Many geologist subsequently studied the formation coast. of of marine denudation, and become interested 1 n plains the structure of coastal deposits formed in the course of marine transgression anđ regressions. The geological and geomorphological study of coasts was the widest and most

rewarding, since its aim was to study the general course of the erosion cycle in the development of relief, as well as contemporary processes in the alternation of coasts. Gilbert (1885) and Gulliver (1899) who examined general theoretical problems were pioneer in this trend.

The first classification of coasts and important general conclusion are to be found in the work of Richthofen (1901). Major summaries appeared in the early twentieth century, as Davis (1912) followed by Johnson (1919) in the United States, and Passerge (1912) and others in Europe. Johnson's book first published in (1919), remaine to this day the most complete theoritical study. Some of the work of Russian scientist has also found a place in the world literature. For example the works of Sokolov (1884) on dunes, the  $\epsilon$ arlist work of Krendovikii (1884) regarding the problem of the origin of accumulation coastal forms, Obruchev's work (1908) iongshore drifting of detritus and a number on the of regional studies by other geologists. Much regional work and theoretical research is still being carried out by the of Coastal Dynamic and Morphology Department at the Oceanography Institute.

In U.S.A. the Beach Erosion Board begen its work in the 1920's. Many universities now carry out research on coastal zone management and development. University of California and Chicago University are carrying out coastal research and publishing their results for many years. The state University of Louisiana has recently set up a special

institute of coastal study at Baton Rouge University of Miami (Florida) has set up a laboratory of coastal hydraulic engineerisng.

organisation of research in France is reflected The in the publication of the Central Committee for Oceanography and the study of coasts. Excellent model studies of coastal zone are also carried out at the hydraulic laboratories at Chatou, Grenoble and other places, Kuenen (1959) describes the profound research of Dutch authors. The wide SCODE of British work is apparent from King's book (1959). The criticals evaluations published abroad in the last twenty years include a langthy chapter in Shepard's Marine Geology. Guilcher has done highly compressed study of the geographic trend (1954).

The theme and system of coastal management is not new, it has existed through out the Indian history also. but Evidence of sea port system at Lothal (Gujarat) and at maky other places highlight the existence of coastal management during Indus Velly Civilization. Ancient and medival man had simple and limited type of coastal management based on needs, experience and knowledge. It should be noted that the data and this literature on coastal management are meagre in the countries. The available materials on this subject are scattered and limited in scope and approach. Although the scholars from different fields have contributed much.

Schafer, M.B. (1970) has done a appriciable work on biological resources of the coastal zone. At first he tried

to define the coastal zone on the basis of human activities with marine and marine environment. He says, "Coastal zone is roughtly the sea and land adjacent to the interface. encompassing that region where terresterial activities importantly impinge on the marine environment, marine resources and marine activities, and where marine activities importantly impinge on the environment, resources and activities of the land". Although not a precise bondaries can be demarcated, but it is very ovious that coastal zone is rich biological province and keeps special importance in several ways. Schaefer pointed out that due to the rapid growth of population and the concomitant urbanization around the coastal zone in Californea a adverse condition for biological communities has been created. Similer situation been existing in the eastern coast of U.S.A. The has multiplicity of human activities in the coastal zone, for the production of food and other amenities, as well as for disposal of waste materials very much affect the coastal in multipie ways. Thus man is violently environment disruptive alement in the ecological regime of coastal zone. The author has view that with the increasing human activities in the coastal zone it is not possible completely to preserve the pre-existing ecological regime. The central problem there is to decide what ecological revisions and adjustment are desirable from the standpoint of the long range welfare of manking and how they can be attained. So, the author's main purpose is to examine significant relationships of man

and living organisms of the coastal zone and the conservation of coastal biological resources. He suggested that for better coastal planning, the data of living resources, climatic condition of the zone and human activities is necessary. For this aregional authorities , for the management of the coastal zone j.s required according to different geographical unit.

Horting F.J. (1969), made a similer exercise as Schaefer. Horting emphasised on the conservation of the mineral resources. He also stressed on the importance of the coastal mineral resources and its development for the society. These should be an optimum development of offshore resources for the nation. The author pointed mineral out that there is a good administrative set up in the U.S.A. to Control the mineral resorces. For this coastal area are divided into many zone of juridiction. The development and consservation of the mineral resources are inextrivicably intertwined with the conservation of other non-living extractive resources such as geothermal energy; and with the dynamic of the ogan environment. Horting says that the optimum ressource allocation requires the most effective application of the principles of multiple use to a specific area to the maximum degree feasible.

David Sternlight (197i), discussed the planning of physical and organisation systems for the use of the coastal zone. This planning include systems structuring analysis and design, programming and subsequent feedback and evaluation. The author also pointed out some issues related to conflicts and their resolution of the coastal zone. The coastal zone conflicts can be solved by serveying the social interest.

Many models and techniques have been presented by the author to solve the conflicts. He said that in the planning system and designing procese of coastal management there are five elements or stages to proceed as (1) Objectives (11)Alternatives (111) Cost and benefit (1V) Criteria and (V) Models. Here objectives are aims or goals in a particuler problem of choice. Alternative are different ways or systems for achiving objectives. Costs are the resources used up by each alternative. Criteria are rules for choice. With the establishement of Criteria the next step is the process at choice to construct a model or models. During planning process, design and analysis are used to select alternatives. The management will be effective only by good policy and implimentation of the policy. The author represented many diagrams to illustrate the ideals and planning model.

Schneldowind N.F. (1971), emphasised the importance types of data needed for coastal development planning. and Data can be divided into two groups (i) Environmental data (11) Inventory data. The author says, the major regulrment development of a coastal zone data network for the is to provide some centralization of storage and processing within each zone. The data should be modified and simplified by advance technique (computer). Some of the measures which are needed to develop a coastal zone data network are the

 $\mathbf{18}$ 

following --

- Development and maintenance of an inventory of coastal zone data.
- (II) Establishment of a control data centre and coastal zone data system.
- (III) Development of a consistent method for indexing and storing the data.
- (IV) Establishment of interzonal and intrazonal data format and transmission standards.

E.A. (1970), pointed out Peearson the environmental and ecological problems due to waste disposal in the coastal zone. He identified the types of waste disposal and also presented the solution of the problems. He classified waste disposal system in two groups. (1) The estuary-coastal discharge dilemma, and (11) the open coast desposal problems. The author is of the opinion that the treatment of this waste is very necessary for maintaining the the coastal environment. Therefore quality of the environmental planning is necessary at the coastal zone management for the balanced development. Any impairment of environment of coastal zone directly affects the living and non-living communities and the hunman settlement of the coast.

Halliday, J.E. (1987) conducted a good study on coastal planning and management in England and wales. He used districtwise and the coastal zonewise records for this purpose. In England and wales, the district councils are

respossible for the coastal management and planning. The paper revels that in England and wales coastal management is very well developed for the purpose of Trading, Defece. Fishing, Agricuiture, Residential area, Recreational and Industrial developments. There is a hierarchy of the system of coastai management with integration from top to bottom. Halliday discussed the coastal planning and management at local levei on the basis of data collected by postal survey. The key issues addressed were the identification of a coastal zone, the way of administration at district level, its ownerships and the exiting policies, management and plan for He suggested to give more power and the areas. decision making responsibility to the local level agencies.

Nordstrom, K.F. (1988), has discussed the changing environmental policy on the Oregon coast in U.S.A. due to the grading. So his study is an assessment of the effects dune of the new policy on the value of dunes for shore protection and implications of the policy for the future shoreline The Oregon initiative pointed out the need management. to re-evaluate and alter environmental control, according to It reprints a schift of policy from public needs. strict compliance with standerds of environmental compatibility to a more lemient approach that seeks to accommodate the land use rights of individuals property owners. The purpose οf the study is to assess the implication of the new grading policy for future erosion hazards and to apply the finding the of Oregeon study for management of other coastal area of the

United State of America.

David Key (1988) pointed out that the coastal zone has become an important place of recreation in Britain. But huge discharge of waste material in coastal zone has created many ecological problems. He said that the essential Bacteria which found in water and needed for human being are are decreasing in the coastal zone. Some other problems of pure and toxicated water have also been discussed in his paper. The author says that the standard quality of water covers physiochemical and creithetic aspects of a bathing water as weil as the more often dvoted enteric indicator species. So enggertion have been farmand to maintain the waste quality of the coastal zone for bathing and other purpose. The prevention of water pollution should be the integrated part of the environmental planning of the coaster zone.

Chrietersen, E.M. (1972), in his study said that poilutants are mixed within water masses due to turbulence generated by river currents and tides. The vertical mixing is inadequate to homogenize the vertical water column, while horizontal mixing may be very slow indeed. The result 15 pollutants stay in well defined horizontal layers that and these layers may be horizontally discontionuous. that The author found many veriabilities of water near Baston Harbour. says the pollutant varies from two to one over times He of the average. This variability and its occurence has been shown by histogram. He discussed many properties of water with the many combination of temperature and salinity in

water masses, formed by mixing of pollutants of harbour and the bay water. The author suggested that in order to get the variability and the actual transport mechanism for polluitants in coastal water, one almost has to chose the water masses around, rather than take data at well spaced stations. And one can do this by developing new tools for observation with the help of modern technology in data question, data handling and interpretation.

Palmer, H.D., (1972) focused on the importance of skilled manpower for coastal zone studies and the economic importance of the dynamics of ocean floor. Trained manpower is very necessary to make survey and studies of sea flooor. Although, the research of sea floor is very typical work. It needs knolwdge, courage and developed technology. At present very limited area of sea floor has been exploited. The author says that 90% of all activities of offshore occurs within a prism comprised of depths less than 100 feet and less than three miles to the coast that is why this coastal zone seems vital important region for resource development. research submersibles now in operation. Several of the The models are well suited for coastal smaller zone investigation. These information of the ocean is also very economic necessary for the use οf the coast. Polcyn, F.C., (1972), emphasised the development of the technology for the coastal zone survey. At present, the remote sensing involves more than new instruments and collection platforms. He says that the information

geathering system involves not only the devices in their vehicles, but also the fields of computer data processing, information theory, display devices and large inforamtion networks. The needs to make a rapid assessment of changing conditions requires that the system available have the capacity to cover large areas in sufficiently within a short times. Although the science and technology has made a rapid progress, but the coastal floor exploring technique is not so impossible, according to authors view.

Twiss Robert, (1972) has paid emphasis on coastal planning of California in U.S.A. and pointed out Some implication of land-oriented coastal planning that should be of concern to marine interests. According to Twiss, the use of marine and Land-oriented resource balance must be achieved if the coastal zone is to be maximum benefit to society. For the planning the information of environment and physical properties of the coastal zone is very essential. The inventory of coastal areas according to desirability for competing uses enables the planner to assess relative opportunities foregone if a use is allowed to occupy a coastal location. So the author outlined here an approach to coastal zone planning that would incrementally retionalize and environmentalize the planning process. The coastal zone planning system will be able to incorporate technical anđ environmental aspects of the marine sector.

Robert Ellies, (1972) discussed a combination of system techniques to organise, synthesize, analyse and apply

information for coastal zone management. He says that the coastal zone planning and resource management require an understanding of the complex melieu of interaction and activities talking place through out this region. Author says that "an integral objective of the programme is to develop a blueprint or conceptual framework that relates data, information, predictive techniques, environment interactions, methods of analysis and application into one system of producers tools and instruction for use of planners". Elis gave much importance to the coastal management information system for coastal zone management. He has suggested four basic objectives of the coastal studies as-

- (1) To know the existing condition of the environment in time and space.
- (11) To predict the influece of causal factors upon the condition of the environment in time and space.
- (ill) To assess the effect of the conditions on marine related activities.
- (IV) To select from these alternative the combination of activities and conditions which best suited the mix of stated goal and needs.

The author presented many schematic diagrams to represent the data collection, storage of data, interpretation of data and the planning and management of the coastal zone. The author is of opinion that environmental planning is the integrated and essential part of coastal

#### planning.

John Pleasnts, (1972) says that one of the most aggravating problems for coastal zone managers is. the aeguisition and review of data. Pleasants pointed out that "waking relevant data, properly organised and presented, available to advisors, managers and researchers is the needs the marine environment and resources, research of and management system". He thinks that the information and research needs is a continuing inventary of problems that reguire answer to permit successful management of the coastal zone in our area.

Whalen, H., (1972) has discussed mainly the models and techniques needed for coatal management. Primarily а hydraulic model is utilized to predict physical parameters of the environment or changes to the environment as a result of processes. dynamic These quantities include current, wind waves, tides, salinaity, temperatures, edge waves, rip current, tidal flushing and so on. The author has also discussed the models and techniques for estuarine project studies, estuarine management studies, beach development investigations, harbor construction and artificial island and reefs studies. It is pointed out that the scale mode 1 studies are perhaeps the most valuable and versatile tool available for effecting a reliable evaluation of coastal zone management plans. It is author's view that although many problem remain to be resolved, the majority technical of problems encountered by coastal engineers can be effectively

solved within the present state of the art in conducting hydraulic scale model investigation.

Literatures available the topic "Coastal on Zone Management" are inadquate. And they are limited l n their scope, magnitude and approach. But it has become very clear from the literature survey that, there is a great need of coastal planning for utilisation of immense source of resources of the ocean and ecology of the ocean. Very few countries of the world, particularly the developed countries well developed coastal management system. have This system totally lacking in developing countries. The is coastal planning includes:-

I. Effective policy making and its implimentation.

II. A well effective administrative set up for coastal zone.
III. Planning for economic utilisation of living and nonliving resources for the benefits of the mankind.

IV. Planning for environmental control of the coastal zone.V. Manpower planning.

VI. Research and evaluation of the plan.

TH-JORG

For this we need a advanced and modern technology. The collection, analysis and distribution of data of coastal environment and the prime requirements for coastal planning. The same coastal plan can not be universely applicable for all countries. Because the planning depends on coastal structures, relief, geomorphology, oceanic currents, waves, available resources and the rate of erosion winds, of the DISS coast and deposion in the ocean.

DISS 910.9146095475 K9602 Ge

21

Today, the ecological problems of coastal zones due to excess utilisation of coastal resources and due to industrial and municipal wastes have become a great concern for the coastal planners. Second concern is the economic utilisation of the resources because it needs technology, which is highly costly.

As far as Indian Coastal Management is concerned, it is not so developed. Although, Indian Govt. has been giving much importance to the ocean during plan periods. But the management is very limited in scope.

India has roughly 6100 KM long coastline. But in most Indian coast is not suitable for utilisation cases. due to indentation, narrow and deep coast. The Indian ocean not only keeps the resource important for India. but Its importance is greater in the fields of defence, security and transport. Indian population has been increasisng by ocean lips and bound. This population problem forced India to look the ocean, which is the vast store house of water, into energy, minerals and biological resources. Therefore India should have a better coastal management to strengthened the coastal programme. For this at first Indian coast should be devided into different suitable zones for better planning and better exploitation of marine resources and environmental management.

#### <u>References</u>

- Schaefer, M.B. "Conservation of Biological Resources of the coastal zone". (1970)
- 11 Hortig, F.M, "Conservation of Mineral Resources of the coastal zone" (1969).
- 111 David Sternlight, "System Planning and Control: Coastal Regions". (1971).
- IV Schneidewind, N.F, "Information System and Data Requirements: Coastal Development Planning". (1971).
- V Pearson, E.A, "Marine Waste Disposal System Alternatives and Conseduences". (1970).
- Vi Halliday, J.E, "Coastal Planning and Management in England and Wales".
- Vii Norditrom, K.F, "Dune Grading Along the Oregon Coast, U.S.A. : A changing Environment policy", <u>Applied</u> <u>Geography</u> (1988), 8, P 101-116.
- Vill David Kay, "Coastal Bathing Water Quality: The application of water quality standards to Welsh Beaches". <u>Applied Geography</u> (1988), 8, P 117-134
- 1X Christensen, E.M., "The Large Varriability of Water Quality: In Coastal Water and suggestions for how we can handle Them". (Massachusetts, 1972)
- X Palmer M.D. "Nanned Submesibles for Coastal zone studies Extrarangance or Economy"? (Wectinghouse 1972)
- X1 Polcyn, F.C. "Modern Approach to Coastal Zone Survey". (Michigan 1972)

- X11 Twiss Robert, "Method for Environmental Planning of the California Coastline" (California 1972).
- X111 Robert Ellis, "Coastal zone Managment system: A combination of Tools". (1972).
- XIV John Pleasants, "The Marine Environment And Resource: Research and Managment System". (Virginia 1972)
- XV. Whalen, R.H. "Evolution of Coastal Zone Management Plans Through Models Techniques" (1972).

CHAPTER III

.

INDIA'S COASTAL ZONE AND REGIONALISATION

#### CHAPTER III

## India's Coastal Zone And Regionalisation

#### Regionalization:

Regional approah in geographic studies has been lona regarded as. inherently geographic or rather the focal Concept of all geographic work (Brock. J. 1965). It deals а particuler area of the earth and studies through geographical factors like physical, biotic and human. These factors work in union and intersecting among themselves and with other areas over a long period of time provide reletive homogenity or a distinctive chapter to it from the neighbouring aereas.

Like other geogriphical areas of the earth. Indian determined and further divided into individual region are units according to the degree of homogen ity of the various geographical phenomena. At present most of regional works and monograph divide the regions in different order of units and Sub-units, although no standard hierarchical scheme is followed. The earliest scheme of broad regional division was prepared by Mc Farlane in his volume, "Economic Geography". A very well known work has produced by Stamp, D. who drew up marking scheme of the division of India during 1922-24. a The factors adopted in this demacation of region, produced by stamp, are primarily phylography and structure and secondly climate. He divided India into three macro level regions and twenty-two sub regions. The macro regions are -

a. The natural region of Mountain Walls.

b. The natural regions of Nothern Plain.

c. The natural regions of India Plateau.

Spate, O. H. K. has brought forth, 34 regions of the first order under the three macro-region excluding islands, 74 of the second order with about 225 sub-diviriory. This view regarding regionalization is very flexible and dynamic. But there is much scope and a case for the fourth division i.e." the Indian coats and islands. This has been stated by Ahmad, K.S., Ahmad Planks in separating the coastal plains from the Dccan region and thus provids a four unit division. He states that relief and physiography of coastal area makes separate identity, that is why four-unit division will be а appropriate. Pithawala published a work on the regional division in the Journal of Madras Geographical Association in 1939. He adopted the factor of physiographic uniformity as master principle running throughbout the hiararchy of а Regarding the forth macro division regional devisions. Pithawala holds that the coastal low lands are more Shore Facies" of the Deccan Trap and sorthern plateouprovinces.

According to Singh R.L, "there is obviously no end to this sort of Fission what seems important here is not the detail of the two coasts differentiating them from each other but rather the more obvious fact that the coastal lowlands are basically different from the inner vast plateau complex". Concluding above study one can simply state that geology, structue relief and physiography together with the

 $\mathbf{26}$ 

positional factors provide a fairly clear-cut division of India into four units viz.

- i. The Himalayan Mountain Region
- 2. The Grent Plains
- 3. The Peninsular uplands
- 4. The India coasts & Islands.

These are simple but effective macro division of the country in this study the researcher is more concerned about the forth macro divison i.e. Indian coasts and Island. It has been divided into 4 sub-divisions i.e. Gujarat Region, The West Coast, The Eastern Coastal Plains and The Indian Islands. The distinction between the Gujarat region and the west coast has been accentuated by the Gulf of combay and the core like situation of the Girnar hills. The schematic classification is as followed

<u>The</u>	Indi	anCoast	<u>s</u>	and Is	alands	
The Ind	ian East Co is province			; coast gion		; Gujarat region
	Andhra coastal plain ! Krishna Godaviari delta ! Vishakha- patrnam region	coastal co region   	ast co !	ataka Mal ast c Malabar Coast North	coast red   ea   	jarat Gujarat gion region ast west i Kathia- Bhuj war region region
Chilka regior			aiore in	Ahmedak region	ad Khemi regio	
l Vaigan Tambraparni	; Delta i region		: North Kanara	:	Sout Kana	
Arabian sea	Island				Bay	y Island
Amindivi Islands	¦ Laccadiva Islands	Mincoy Islands		: Andmar Island		Nicobar Islands

### General Geogorophy of the Indian Coasts.

"The coast is a zone of varying width, including the and extending to the landward limit of penetration shore of marine influence. The crest of a cliff, the head of a tidal esturay, or the solid ground that lies behind coastal dunes lagoons and swamps", (Bird E.C.F. 1969). "Coast in the land immediately behind the cliff and 'coastline' zone `the as cliff line or its edmivalent, the margin of the land ۰. (Wordridge & Morgon 1959). In other words according to Zenkovich 1967, The term coast will be used for a strip of land, the relief forms of which have been created by the sea at a given mean level. On cliff (implying districtive marine action) the inner limit of the coast runs along the upper edge of the cliff, on accummulation coasts it will lie along the inner margin of the contemporary terrace. The term coast will also be applied to the wider strlp of land that retains relief forms created by the sea at high levels. If there are no morphological trace of elevation, the provisional limit the coast is provided by a line connecting the of heads of the bays. And geogriphical area sorrounded by the inner and outer margin of the coast is called coastal zone. The land immediately behind the shore may be regarded as the coastal zone but its extent is difficult to define. It is obviously narrow where highlands formed by mountain and plateau stand immediately behind the shore zone. It is wide in area of low relief, eg,depositional coastal plains or plains of marine

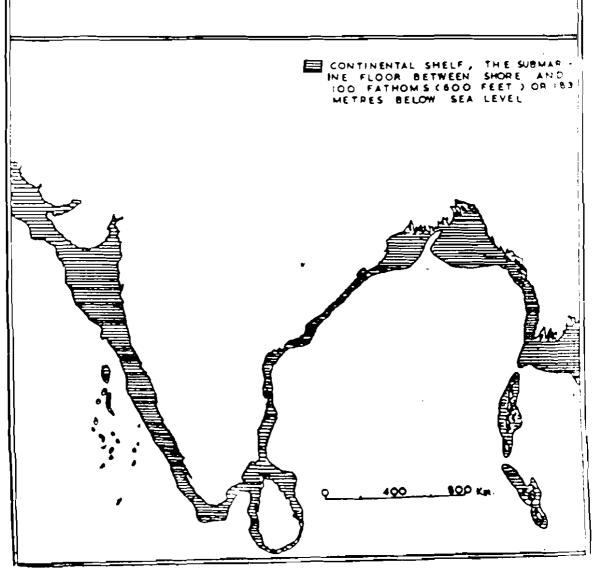
 $\mathbf{29}$ 

abrasion or recently imergent marine floor of lowlands of desert levelling etc. No doubt it is possible to indicate in such general term the extent of the coastal zone but it extremely difficult to lay down in exact term to that extern and physical characteristics of this zone.

According to E. Ahmed if all the land ice of the present would melt it would cause an eustatic rise of time the sea level by about 50 metres. On this basis in Indian context 50 contour line may be taken as a very rough inner limit metre. of the coastal zone. Following this concept the inner margin coastal zone would pass through the head of Ganga the of On the Circar coast it would generally be within 30 delta. Km of the shoreline. In the Deltaic region of the Mahanadi, Godaveri and Krishna this line penetrates much deeper up to 100 km. This line would normally be 50 km from the shoreline on the Coromandel coast. The coastal zone reaches one of its narrowest point near Cape camorin where the 50 mt contour is only a few meters from the shoreline. On the west coans the inner margin of the coastal zone is approximately between - 15 km from the shoreline on the Kerala and Karnataka and 20 and within O to 15 km from the water line on the coast it is Coast. Further north in the Cambay region Maharastra about 50-60 km from the shoreline. In Kathiwar, the coastal zone is variable. On the southeast rocky and cliffed area inner margin of the coastal zone varies from 5 to 40 km the shoreline. In S.W. Kathiawar from near to Diu the from Dwarka it is about 20-30 km inland. The position is similar

MAP 1

# CONTINENTAL SHELF



round the coasts bordering the Gulf of Kutch. Practically there is no coastal zone in the Laccadive group of island because the coral reefs are nowhere more than 10 m above the sea level. In the group of Andaman and Nicobar, the interior of most of the islands consist of disected high rocky ground. The highly dissected interior is steeper on the easstern side of the islands. Consequently the 50 m contour occurs over highly dissected densely forested rocky slopes and nearer the shore on the eastern side of the islands.

#### Topography

monotonous dead level plains is the special Alluvial characteritics of the intermediate coastal zone in gangatic coastal zone adjoins the delta region. Shoreward the mangrove tidal forests of sunderban. Approaching westward the monotony of the coastal plain in Balashore and Midnapore broken, by sand hills representing in blown beach dunes. is the Mahanadl delta region the topography of the coastal In marked by mangrove swamps towards the shore. region is Southwest of Vishakhapatnam the rocky interior approaches the The topography of the coastal zone, in the Godaviri shore and the Krishna deltas, ranges from the tidal mangrove swamps near the shoore through alluvial tracts carrying sand 50#e Further southward between the Krishna delta and dunes. Pondicherry i.e. up to about northern limit of Cavery delta, the coastal topography is very torne without any hills in the immediate background. Proceeding southward the coastal zone

characterised by low alluvial plain country upto is Cape But in Rameshwaram penisula the dune belt is Camorin. 3km wide. Around the cape there is highly dissected coastal zone marked by pronounced entrenched meanders of the stream like Tambraparni, Neyar Attingal and Attikara rivers. The Seaward margin of the coastal zone in formed by the steep hilly slopes that flank the coastal lagoons and lakes which are sometime cliffed. These characteristics prevail in the Kerala and Karnataka coastal zone. Near Karwar the shoreward margin of the coastal zone is dominated by high sea cliff and promontories which are frequently at the waterline. Here coastal interiar is worked by the highly dissected lower slopes of the Western Ghats and the coastal plain is generally very narrow. Northward near Kundalika river there

is rising low coastal alluvial (18 32' N) tract marked by a series of successive belts. The coastal topography in the camboy region is marked by low plain topography north of Bulsar and Bhaunagar. As a result of such topography the shoreward margin of the coastal zone adjoins the marshes which frequently 8 km in width. Within the marshes there are interfluvial patches of higher cultivated ground carrying settlements. Between Bhauvnagar and Diu the coastal zone is marked an irregular surface dotted with hills and swampy lowlands. The coastal margin between Diu and Dwarka adjoins narrow beach ridges. In the Kutch most of the hilly interier can be regarded as the coastal zone but on the north in the Rann of the Kutch one of the most prominent features of the

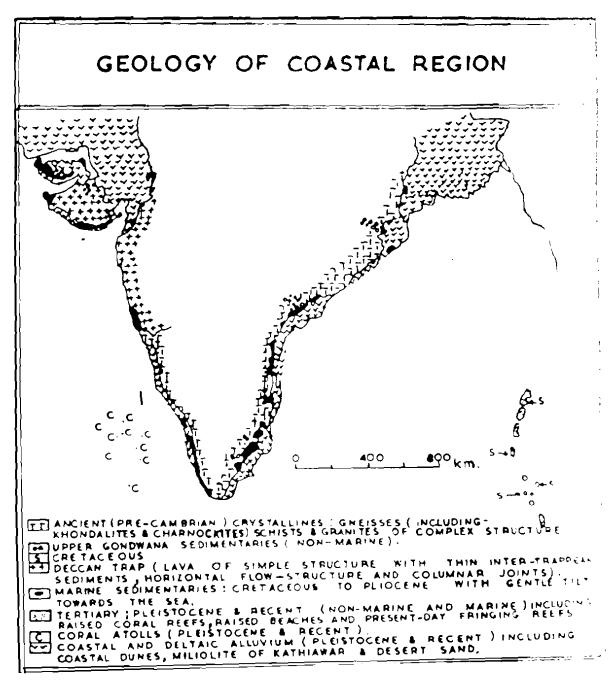
Ci.C

coastal zone is formed by the long line of dead but high cliffs.

### Geology & Structure:

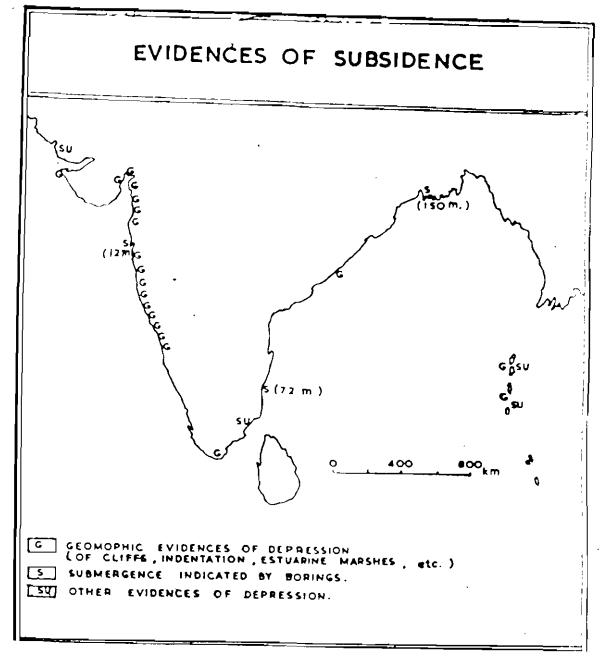
Geologically India's eastern coastal zone, from Ganga delta to Chilka lake, is of pleistocene and recent alluvium. Here а number of faults have been discovered which are additional evidence of tectonic instability of the al.uvial formation. The coastal zone in the Ganga and Mahanadi delta relatively unstable because of recent is faults in the alluvium and recent to ancient fractures in the under lying basement (Norgan, M.1959). In the North Circar coastal region the geological formations are the gneisses and granites with frequent patches o f Charnock i te and Khondalites. In the region of Godavari and Krishna delta, the geological features are similer to those of the Mahanadi. The thickness of the recent alluvium gradually decreases from shore to nothing near the delta heads, where the the crystalline rocky interior appear. The Coastal region in this tract is underlain on its north-estern and south-western margins by Prmo-Carboniferus fractures that bordered the ancient Gondwana rift vallys. Southward between the Krishna delta and cape camorin there is a continuous belt of coastal allvium of varying width. Landward of this belt there is a discontinous belt of sedimentaries ranging in age from the upper Goudwana to pleistocene. The upper Gondwana occurs near are Crystalline Ongole, Madras, Madura and Ramnad. There

MAP 2



gneisses of Cardamon hills near cape camorin. North of the Quilon, a belt of coastal allivium of variable width occurs the coastal plain up to near Karwar. in This belt of alluvium directly adjoine the gneisses and granites of Dccan massif. In western coast for a length of 350 km between Mahe and Quilon the laterite covered Warkalli and Quilon beds between the coastal alluvium and the gneissic intervene Near Karwar and northward the coastal interior. region is having granites and gnelsses in Goa and further north up to 17 with a few gneissic interruptions the rocks are lateritecovered beds in Ratnagiri district. Behind these ∎arine coastal zone Tertiaries there are gneisses up to 16 15'N and further north we have the Deccan Lavas. The coastal Tertiaries in Ratnagiri are very thin deposits resting unconformably on the Deccan lavas. The lava has a number of geographical characteristics. It is marked by prismatic joints. Over most of the cambay coastal zone their is coastal alluvium. Eccene-Miocene exist concealed beneath the alluvium on either side of the Gulf. This has been proved by the discovery of petroliferous beds. In Kathiawar Peninsula Deccon lava forms the inner parts of the coastal zone. In the north it touches the shore line where the coastal and shore zone are formed of low plain and marshes as well as cliff. Eleswhere the coastal region is partly coastal alluvium and partly of tertiarles. According to Wadia, D.N. 1961, "It is believed that the Kathiawar peninsula stood 150 feet lower than at present and was probably in pleistocene

MAP 3



time an island or group of islands". Dwarka beds of oligocene-pliocene is lying near Dwarka which is made up of clays and ferminiferous limestones. Kutch coastal region is formed by a belt of alluvium. It consists of windblown loam and sand underlain by clay 5 to 16 km wide. Solid rocks appear only at one points on the shoreline.

There is little of coastal zone in the coral atolls of the Laccadive groups where the reefs are only a fer meter broad and rarely more than 5 meter above the sea level. In the Andamon group, particularly in the north Andeman island the entire coastal zone in composed of Eocene Conglomerates and sand stones. South Andmans are also more or less similar but here sandstones and clays are predominent in contret with the N. Andmans where conglomerates predominate. Middle Andman represent geological transition between the two.

#### Erosion:

In the coastal zone of India erosional fectures may broadly be groupted under 3 heads: Cliffing, sheet erosion and gully erosion. The landforms of the coastal zone as a whole may be divided into erosinal and depositional features. Erosional features and processes generally characterise upstanding areas specially of marked slopes, while the depositional features occur in area of minimum altitude and of level topography. In highland coastal area cliff at the head and pocket beach or marshes at the head of bays and inlets, are important erosion at topography. The tracks

where the seaword margin of the coastal tract is a low land depositional features e.g. deltaic sedimentation, estuarine marshes, and dunes and river alluvium are the charateristic features.

According to Ahmad E, "In Indian coastal zone, Gully erosion and the formation of bad lands is developed to a high degree in the Gulf of cambay, in the valleys of the Tapti. Narmade, Mahe and Sabermati, particularly north of the Narmada". The Gulf of cambay coastal zozne is one of the most spectacular regions of India in respect of land and gully erosion. Ravines as deep as 2 to 3 metres scap practically the whole surface in the coastal zone between the Narmada and the Sabermati. Some gully erosion also characteries the coastral zone in eastern and southern Kathiawar, a few localities in the zone between the Godavari and the Ganga. However, sheet erosion is guite marked in all the above noted areas of gully erosion. Sheet wash of soll and sediments also occur to a marked degree in the region of the Western Ghats and North Circars.

When we look into the depositional features of Indian coastal zone than we see that the coastal zone from Midnapur to the Godawari is marked by coastal sand dunes. The coastal dunes are low in relatively protected sites e.g. Balashore and Nidnapur coast falling on the lee of the Mahanadi delta. Casuarina trees growns in continuous clups arrest the landward March of the dunes in all the Indian coat and shore characterised by coastal dune. The sand dunes in the Circars

coatal zone are generally oriented as obolong ridges extending from S.W. to N.E. in conformity with the force of the prevailing wind i.e. the S.W. Monsoon. In comparision to N. Circars, on the caromandal coasts sand dunes are scarce. Near Cuddalore on its south there are sand dunes and hills about 20-30 m. high. Up to cape camorin the dune hills are more or less continous but lower i.e. 2 to 5 m in hight andoccupy narrower zone, remaining close to the shoreline. In the relatively arid Tirunelveli area, falling in the rain shadow of Cardemon hills, notable series of round sand dumes. locally called "Teris", is found. But although they are features of the inner coatal zone they are not of coastal but inland origin. Here the ward-teri refere more appropriataly to the upland, formed by sand dunes then the level sandy country. On the western coast particularly west of Cape Camorin near Trivendrum, there is dune belt occuring partly the shore and in the coastal zone streches about 25 in kπ. But this dune belt in more or less a featureless pile of Such sands also occur between Cochin and Calicut. The sand. dunes are totally absent, where the coatal plain is nonexistant and the rocky surface plunges direct by into the sea the lagoons and back-waters. On the western side of the or Indian coast some dunes occur in the coatal area of Surat, Bharoach & Kutch coast. Another zone of dunes occur between Veraval and Dwarka on the south-western Kathiawar coast. Вy summarising the characterstics of the coastel dunes it can be concluded that they generally occur in the non-cliff, 104

coastal plains, mostly on the east coast, being Scarce on the west coast. Concidering the orientation, Indian coastal dunes are quite complex but mostly the dunes run parellel to the shore line. Sometimes they are transverse to the coast as in the case of Godavari delta.

The other important depositional feature in the coastal zone is river alluvium. The topograppy of the coastal 10w lands are responsible for such features. The east coast alluvium Consists chiefly of clay with Kankar. Gravels and sand also occur frequently. The thiknesses of the alluvium and the slopes of its surface in the coastal zone are related the catchment, its geology, topography and precipitation tσ falling within it. The rapid torrents of the Western Ghats plunging on the steep shopes discharge most of the sediments into the sea and the coastal plain is either very narrow or no-existent. In the east coast zone the large quantity of spread by widely socillating streams. sediment is The zone is immediately behind the mouth of streams coastal and is consequently characterised by deltaic esturine features of alluvial deposition. In India's many parts of the coastal zone, laterite (mostly low level laterite) forms an important an depositional fetures. Here it occurs as intrrupted fringe. In the north of Bombay it is almost absent but is seen between Bombay and Ratnagiri and then throughout large tracts of the low country separating the Western Ghats from the sea, as far as Cape camorin. On the east coast, laterite almost everywhere rising from beneath the alluvium occurs

 $\mathbf{38}$ 

which fringe the coast and sloping gradually upwards toward the interior. But it is generally much thinner deposit than on the west coast. (Pascoe E.H. 1970)

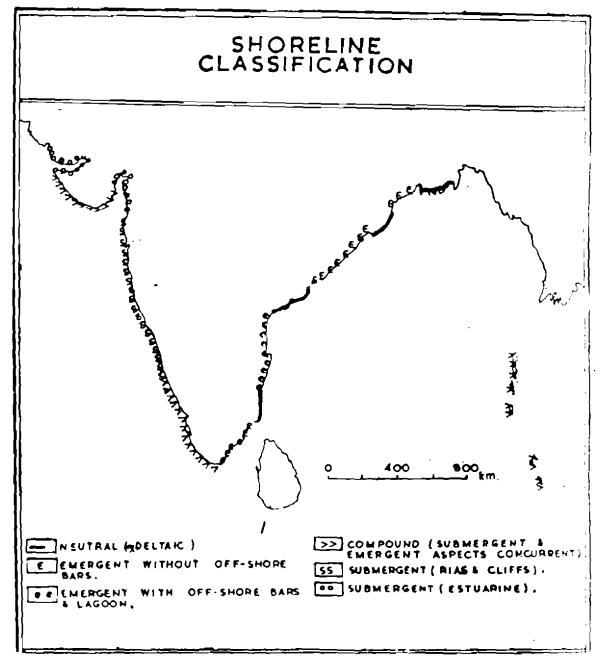
## <u>Classification of India Coastal Zone</u>

In a broad sense the very term 'Coastal zone' includs the coast and the shore. We defined the shore, coast & coastline for further classification of the coastal zone.

The shoreline is the junction of sea and land. This shore line is not static. It becomes longer and noves the low-tide. It moves landword at high seaward at tide. Thus there is a zone betwen which the shoreline migrates. The zone between these highest and lowest of shsorelines can called the shore. According to Johnson D.W. "The be shore that lies between the ordinary low and high tide zone, has been called foreshore and that above the same immediately at cliff-foot as backshsore". Johnsons division the of the belt into three zones- off sh ores zone, shore littoral and coast has been accepted by most of the scholar. Shepard has the inner edge of the wave-transported sand λS the taken upper limit of the shore zone on the basis of the usage οf the Beach Erosion board of the Army Engineers.

While the shore zone is bordered seaward by the offshore zone it is bordered landward by the 'coast' which is the belt of land immediately behind the shore zone. The coast includes the sea cliffs and elevated terraces or low lands adjacent to the shore (Shepard F, 1948). Thus the coastal

MAP 4



zone may contain the elevated or fossilarised shores and can contain coastal low lands. After above explanation for intensive study we shall look into the classification of Indian coastal zone in two heading.

a. Classification of Indian shoreline

b. Classification of India coast.

a. Classification of India shoreline: - According to Ahmed India is having following type of shore

The neutral deltaic shoreline- Such a shore is in Ι. the delta of the Gangga, Mahanadi, Godavari, Krishna and Cavery. gentle off-shore profile, being more akin It has emergent But according to Johnson it is neutral type because type. irrespective of emrgence or submergence such a shore continues to grow sea-word. According to Ahmed E, it is now an established fact that all major deltas such as the Indian deltas are submergent, but such sedimentation subsidence or isostatic subsidence do not alter the basic fact that deltaic shores prograde.

2. North Circars shore- North Circars extends from Ganga up to Krishna delta. Here emergent aspect is dominent except the deltaic shore. Its other important characteristic are straightness, universal development of beach dunes and spits, gentle profile of the shelf and a non-marshy shore zone. According to Guilcher, here sea action is important. Orientation of N. Circars shore is largely coincident with the prevailing winds.

3. Coromandal shore line: It sextends from Krishna delta

to Capa Camprin, and it is dominently emergent in character. Other important features are straightness, a very gentle profile both in the foreshore and backshore. Here off-bars are universaly occuring. According to Guilcher here marine action is main cause of topography formation.

Shoreline of Keral and Karnataka: This shore 4. line is marked by a highly regular out shoreline representing the seaward margin of the off-shore bars. The inner shoreline of the legoons is often highly irregular and rocky and steep heaving a dominating submergent aspect. Such shore is termed compouned. Because there is an outer straight shoreline as representing the seaward side of the off-shore bars. Then there is an inner shoreline represented by the margin of the Khayals (the local name of such lagoons and lakes). The former has a dominantly emergent aspect while the latter has dominantly submergent aspect. The Johnson suggested a the term Compound shoreline showing concurrent existance of aspects of emergence and submergence. Guilcher has attempted only a morphological classification and the Mysore and Kerala shore line will fall in this type dominated by 'beaches' formed under marine action.

5. Shore line of Maharastra- It is very indented rocky and submergent coastline. The shoreline from near Karwar to Bulsar, roughly concident with Maharastra coast and Deccan lava region has a dominantly submurgent natural. Here high degree of indentation warked by ria like shore, and rocky promontories and headlands, mumerous cliff and rock plains,

stacks, sea-waves and bridges and a number of off-shore rocky islands are prominent feature. According to Guilcher this shoreline will largely fall under the head cliffs and rock platforms related to marine erosion.

6. Esturine Shoreline: In Gujarat state round the Gulf of cambay north of Bulsar up to near Bhalnager, the shoreline is indented with deep esturine inlets of the sea. Here submegent aspect is dominated. In this coast thre are a number of eturine islands and sand flats. Mud flats, and marshes are very common in this zone.

7. Shoreline of Southern Kathiawar: Again it is identified as compound shore line. Here between Bhavnagar and Diu the shoreline is fairly indented. There are a number of rocky islands and cliffed points but like Maharstra shoreline, here submergent aspect is not so marked. In this shoreline the cliffs, islands esturies and inlets pointing to submergent aspect while off-shore bars and local straightening of shoreline relateds to the emergent aspect. That's why Johnson classed it as compound shoreline.

8. Shoreline of South West Kathiawar: It is compound shoreline because if would partly be classed as estuaries and marches and partly as beaches and coastal dune's. While the esturies and marshes suggest submegence of the bars, spilts and the remarkable straightness of the shore suggest emergent aspect (Johnson). Here close up study shows that the shoreline from Verval to about Dwarka in remarkably straight and has a dominently emergent aspect. There are bars and

spits on the mouths of several streams. But is marshy particularly near porbander or Maini near the esturine of streams.

9. Shoreline of Gulf of Kutch: It is classified as submergent coastline. Southern shore of the gulf of Kutch, is very indented dispite the low-level plain surface of the coastal interior and has a submergent aspect. It is proved by exiting topography like indentations, deep inlets, a number of off-shore islands and several estuarine river months.

10. Shoreline of Laccadive Archipelago : The Laccadive, Minicoy and Atolls islands are a series of costal atoue. In such area the shoreline is formed by the coastal organism. That's why Johnson indetified this shore line as neutral which means independent of submegence or emergence. Thus to determin the shore feature here coral reef building is the dominent process.

Shoreline of Andman and Nicobars: Again it is also 11. identified as compound shoreline. Although the shoreline of this region are highly indented and shores marked by aspect but thre are a number of other submergent characteristics in the favour of emrgent aspect. These are frequent cases of raised coral reefs and other types o f raised beaches. These give definit proof of recent emergence. Alongwith many cases of sea cliffs carved out in different rock type. This shows recent submergence. (b) Classification of Indian Coast: According to E. Ahmed

 $\mathbf{43}$ 

refer to a classification of the coast we are referring to the classification of that indeterminate ribbon

of country which lies behind the shore zone i.e. behind the innermost limit of the sea during storms and highest tides. So here classification of the coast will not be overlapping with the shoreline type.

Earlier Richthofen has classified the coastal zone but to various basis of classification it due is very much overlepping on one another. For example according to Richthoren the eastern coastal zone of India is an area οf regional alluvial coast', Considerisng only the shoreward section of the costral zone. But on the basis of the structural trends of the Eastern Ghats which are parallel to the coast, the estern coast of India can well be recognised on the longitudinal type of Richthofen. Further looking into coastal Tertiaries and older sediments that the dip uniclinally seaward then the east coast of India should be identified as transvermecoasts. On the other hand considering the edges of Peninsuler plateau it can also be regarded  $\mathbf{a}_{-}$ block coast. So without going into constroversies it will be wise attempt to make a general classification of India coastal zone on the basis of very common physical characteristics. On this basis Indian coastal zone can be classified into following heads:

1. Kathiwar coast

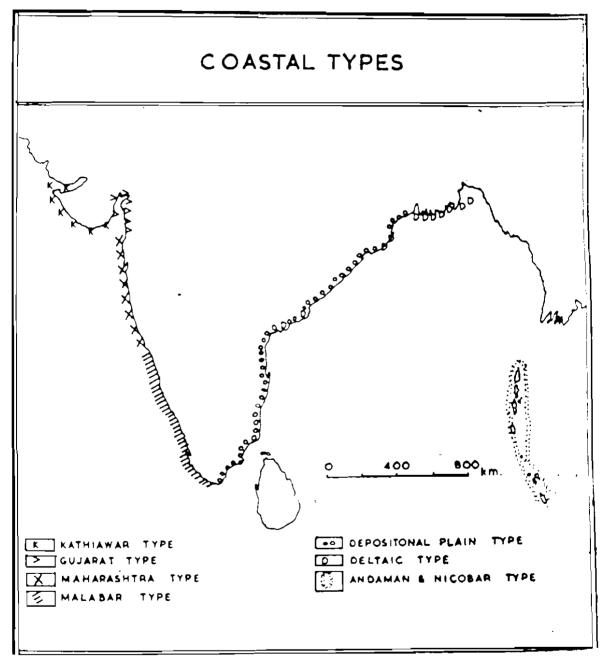
when

we

Gujarat type of coast zone 2.

з. Maharashtra type.





- 4. Malabor type
- 5. The depositional plain eastern coast
- 6. Deltaic coasts
- 7. Andman & Nicobar type.

Kathiwar coast i.e. marked by a lava interior. In the north due to influence of the structure features of lava, besalt directly occurs on the shore. In other area a ribbon of coastal tertiaries and plestocene wind blown sediments occur. Here terrestrial deposition is dominant and has shaped the coastal feature. The coast is parallel to the structural trends of the interior in Kutch and in the Rann excluding western and estern end.

Gulf of Camboy is surrounded by Gujarat type of coast E. ahmed says that here the alluvial zone, Occuring above an esturine shore zone, is marked by gully eosion of the worst type probably due to recent local uplift behind the drawned shore zone.

Maharastra type coast zone extends between Goa and Gujarat. This zone is dominated by basaltic lava of cretacious period where there are no definite structure trends. The lower slopes of the western Ghat supposed to be due to faulting dominante the coastal zone. They occupy the larger part of the above the cliff or river and bays.

In Malaber type the coastal zone is having highly irregulaer terrain. It has been shaped by terreitrial erosion, techtonic disturbances, such as faulting during the tertiary era. Geology of this zone warks structural grains of the ancient gneissic and cryetalline rocks being roughtly paraller to the coast.

The dipositional plain, eastern coast is identified between Ganga Delat and Cape camorin. This coastel zone is marked by a plain whose characteristics have been largely shaped by river deposition. Gentle sloping surface and largely land dominance are the special feature of the estern coastal zone.

In the delta of Ganga, Mahanandi, Godavari, Krishna and Cavery the coastal zone in marked by deltaic deposition and hydrography which overide other physical conditions of the area.

Andman and Nicobar type of coastal zone is dominated by a rugged terrain, North-South folded structure which is longitudinal to the eastern and western coast and transerves to northern and southern coasts.

Conducting the above study it is evident that coastal geomorphology of India is more than academic interest. Although the existing literature pertaining to the coastal geomorphology of India is very limited. It consists mainly of the work of the early poineers of the Geological survey of The physical features of the coastal area India. of India are a sort ot tarra incognita. In the absence of elementary basic information it is too much to expect that we can and inter-relationship between the above-noted understand the characteristic and causes with regard to India.

#### <u>Referance</u>

- Brock. Jan O.M : <u>Geography</u>: <u>Its scope and spirit</u> (1965) P. 58
- 2. Singh R.L., <u>Rigonal</u> geography of <u>India</u>
- Bird, E.C.F. <u>An Introduction to systematic Geomorphology</u>
   Vol. 4 (London 1969), P.2
- Woolridge and Morgan: <u>An Outline of Geomorphology</u>, (London 1959) P. 240
- Zenkovich, V.P., <u>Process of Coastal Development</u> (Edinburg & London 1967) P. 2
- Morgen and Mc Intire 'Quatenary Geology of the Bengal Basin' Bull Geal. Soc. 1959 P. 319-42.
- 7. Triper, G. '<u>Geology of the Andaman Islands with refrence</u> to <u>Nicobar'</u> G.S.I Vol 35, P.4.
- 8. Wadia, D.N, <u>Geology of India</u> (London, 1961) P. 409.
- 9. Ahmed E, <u>Soil Erosion in India</u>
- Pascoe, E.H. <u>A manual of geology of India and Burma</u> (Delhi, 1964) P 1970-71.
- Johnson, D.W. <u>Shore Process and shoreline</u> <u>Development</u> (London 1965).
- 12. Shepard, Submarine Geology (New york 1967) P. 152.
- Shepard, Francis P, <u>Submarine Geology</u> (New york, 1948)
   P. 68.

CHAPTER IV

.

.

RESOURCE INVENTORY OF INDIAN COASTAL ZONE

.

#### CHAPTER IV

#### Rescurce Inventory Of Indian Coastal Zone

India is major coastal state in the Indian Ocean. Īt a coastline extending to over 6000 Kms. Except this has it possess a continental shelf covering 45 million hecters, an exclusive economic zone over 2 million square km., and a brakish water potential of 2 million hectare. During the two decades, these, are the areas in which next the most spectacular advancement are expected. Coastal and offshore activities are rapidly on the increase in India. Very large being planned for the exploration investments are and exploitation of various ocean resources such as food. chemicals, minerals, transportation, recreation and energy to improve the socio-economic condition of the vast population. Roughly 25 percent of the present population live in the coastal areas within a few hundred miles from the sea shore. It is estimated that about 170 million people are directly dependent on the sea for their living or livelihood (Qaşim (1983). So a study of resource inventory in the Indian S.Z Coastal Zone is very much needed.

Resources of the Indian Coastal Zone can be classified under two heads:

- A Living resource
- B Non-living resource

A <u>Living Resources</u>: The zone of maximum importance to mankind today for the exploitation of natural living

resources is the uppermost layer of 100 m of the sea. Thu~ in the zone where most of the photosynthetic production of occurs. It forms about 1.8 persent organic water of the world ocean. From this zone, more than 50 persent of the worlds fish catch is obtained presently. The region occupying this zone are either fairly close to the coast ar very fertile areas of the of the Coastal and offshore in (Qasim s.z, 1983). With the 200 upwelling regions mile India has jurisdiction exclusive economic zone over the living resources in approximately 5,87,600 nautical miles of the Indian Ocean. Some important resources are capture fish, seaweeds, mangroves, coral reefs and mariculture etc.,

(1)Fisheries Resources: In India, marine fish production consists largely of capture of fisheries and for these the intensively exploited areas are found in the narrow coastal India ranked as the eighth largest fishing nation in belt. of fish landings and accounted for 46 persent σf the terms Indian catch ( F.A.O 1986). But one can not say that total fisheries positions in India's coastal water is better. the India's fish catch, for all practical purposes, is confined offshore water. Only one persent of the catch is taken to the deep sea (Rahmatullah Khan, 1982). That is why iп from India's coastal resources there is very much importance of About 60 persent of the total marine catch αf fisheries. the traditional fishing sector i.ethe India comes from fishermen operate about 5-10 miles from the coast.

 $\mathbf{49}$ 

Fisheries sector produces protein rich food of about 25. tonnes of fish annually, earns foreign exchange worth lakh about Rs. 400.00 crore per annum and provides direct and indirect employment to above five crore persons, monthly from traditional fisherman community. Fish production has shown increase from 7.5 lakh tonnes in 1950-51 an 23.7 to lakh tonnes in 1982-83. Overall fish production in 1984-85 was an all time high at 28.58 lakh tonnes. (Tables 1)

The growth of ovewrall fish production during the sixth plan was of order of +3.1 persent per annum. The level C production is likely to increase further considerably with steps now being taken for the exploitation of deep sea areas with the 200 nautical miles exclusive Economic Zone (EEZ). India's coastal fishing that comprises 1,50,000 traditional non-mechanised country craft and catamarans which account for about 60 persent of the total catch. There are also about 18,000 machenised boats which are capable of operating upto 10 Kms from the coast.

According to a survey undertaken by the Central Marine Fisheries Research Institute, there were a total of 1,435,000 fishermes of whom 322,532 (22.5%) marine were active fishermen. The distribution of the marine Fishing population India, is evident Coastal States σf from table II. ίn According to table II, Andhra Pradesh has highest number of fishing villages followed closely by Tamil Nadu, Maharashtra, Kerala, West Bengal and Orissa, Gujarat, Karnataka, Goa andPondicherry. These Coastal States have active fishermen

<u>Table I</u>

	FISH	PRODUCTION	THOUSAND TONNES)					
YEAR	MARINE	INLAND	TOTAL					
1950~51	534	218	752					
1960-61	880	· 280	1160	ſ				
1977-78	1515	854	2369					
1979-80	1481	855	2366					
1982-83	1509	861	2370					
1984-85	1759	1000	2858					
(Source:	Annual Reports	of the Mir	nistry of Food	and				
Agriculture , India 1986)								

-

· —

.

## TABLE II

# DISTRIBUTION OF THE MARINE FISHING POPULATION

# IN COASTAL STATES OF INDIA

			~~~~~~~	
Ştate	Approx. length of Coastline in Kms	Fishing	Fishing	Fishing
l.Andhra Pradesh	970	408	^, ?7,470	64592
2.West Rengal & Onissa	680	182	63,082	15076
3.Tamil Nadu	946	374	2,885856	6217
4.Pondichery	14	21	16414	3785
5.Kerala	560	268	3,91,900	80898
6.Karnataka	270	145	98832	31740
7.Goa	110	40	14865	4067
3.Maharashtr	a (50	299	2,01423	41539
9.Gujarat	1500	179	1,24586	22518
Total		ò13	14351 8	322532

rCource: Planning Commission, National Committee on "" Development of Backward area, report on development of contributed by Calinity, Nov 1983)

population of over 3 Lakhs, the highest being in Kerala (R0,898) and lowest in Pondichery and Goa i.e 3785 and 4067 respectively. In the Coastal areas of Kerala, West Bengal, Andhra Pradesh, Tamil Nadu, Goa, Maharashtra and Orissa, fish forms an important part of the diet of many people. Because, it is the most clearly produced form of protein food used with rice. Its particular importance arises because of the scarcity of animal foodstuffs. In India, fish enters into food mainly of the people living in the Coastal States where more than 80% of the population takes fish.

Pisciculture experts have classified the commercially important varieties of sea fish into 15 groups and fresh water fish into 8 groups. The sea fish group comparising marine and esturine fisheries includes eels, cat fish,.silver bar fish, herrings, anchories, Bombay Duch, makerals, perches, silverbellies, fat fishes, mullets, Indian Salmon, Jew fish crustaceans, shell fishes, and dorab. Some important caught on the west and east coast are:

<u>Shark</u>: Shark is found on the coasts of Sowrashtra, Maharashtra, Kerala, Southern and Northern parts of the east coast of Tamil Nadu and West Bengal in waters 45 to 55 metres deep. It is caught throughout the year. It is important for food and oil.

<u>Dil Sardine</u>: It ranks as one of the best known among commercially imoportant fishes in India. It is extendively used as food and in extraction of oil and Guano (used as

 $\bm{U} \in \mathbb{R}$ 

fisheries). Maximum abundance of this species i from Patnagini in the north to guilon in the South. Kerala (83 persent) and Karnataka (16 persent) contribute the largest share of the catch of this kind. It constitutes about 24 persent of the total marine fish landings. Its yearly production is about 2.5 Lakh tonnes.

<u>Anchoris</u>: Anchories are caught along the Malabar Court. More than 90 percent of the batch come from Maharashtea Coast.

<u>Bombay Duck</u>: It contributes on an overage 8.3 persent of the total catch. It constitutes a major fishery confined within a distance of 6 to 8 KM in Gujarat, Maharashtra coasts from Bharuch to Ratnagiri. Along the east coast it forms only a minor fishery. But on the western coast Maharashtra (35.3 percent) and Gujarat 62.8 persent) together contribute amuch as 58 persent of the marine fish catch of Bombay Duck type.

<u>Pibbon Fishes</u>: It contributs about 3.6 persent of the total catch. These are caught mostly along the west coast in Kerala. The season for fishing generally extends from July to March. They are used in fresh state as table fish and mostly cured with salt or sun-dried.

<u>Miackeral</u>: It is found practically all along the coast of India excluding the northern part of the west coast. It contributs 8.2 persent of the total marine catch. The main

fishing ground of this kind is restricted between cape Camarine and Ratnagiri. 95 persent of catchs comes from west coast. More than 60 persent of the catches are salt cured or pickled. The percentage contribution of different 'ates to the catch is nearby 40 persent by Kerala, 16 persent by Karnataka 15 persent by Goa, 7 persent by Maharashtra, 3 persent by Tamil Nadu, 3 persent by Andhra Pradesh and 2 persent by others.

<u>Pomfrets</u>: They are mostly caught in northern parts of the Bay of Bengal, South Orissa, and north Andhra Pradesh coasts on the east and south Kanara and Malabar on the West. Pomfrets contribute about 2 persent of the total marine catch.  $T' \gamma \gamma$ are one of the highly priced marine fishes with a creat demand for both fresh and dried fish.

Some other important coastal fishing includes f٦ fishes, Indian Salmon, Soles, Cat fishes, Seerfishes etc. Fly fishes are confined to the east reast and are noted for their delicate flavour and high nutrition. Indian Salmon is caught on the east and the west coast. On the Coromandal Coast Trenqueber, parban, Sippikulam and Idinthakarai ; and on the western coast N.Kanara, Kozhikode and Valapad are the important fishing centres. Soles fishery is one of the major fisheries of the west coast. It is cinfined almost exclusively to the Kerala and South Kanara. Silver bellies are confined to coastal belt with greater abundance along the coastline of Andhra Pradesh, Tamil Nadu and Kerala. The y about 3.8 persent of the total catch. Cat fishes form

include a large number of commercial species and form about 3.3 persent of the total catch. They are abundant all along the Indian Coasts. Seenfishes are also found along the entire coastline of India. They contribute about 1.4 persent of the total catch.

Potential Distribution: India with a coastline of about 6100 KM has a large number of gulfs and bays creeks along with the extensive backwaters, esturies, lagoons and swamp: along with the entire coast line. Thus India possess large potential fishery resources. Exploratory surveys indicate availability of 0.6. m tonnes of fish and prawns from the coastal belt upto 80 metres. The backwaters and esturie: along the west coast are extensive. These are widely scattered and are estimated to cover an area of 75.0 lakh acres. The recent estimates are that 2 million hectares of low lying areas are available which can be used for agriculture.

As regards the type of fisheries potential the Demarral fisheries upto 50 metre depth are rich in all states with Maharashtra ranking first (Table III). The potential yield of Demarsal fish resources from within 40 fatham is estimated at about 1.7.million tonnes () however the present landing is about 0.64 million tonnes only. Here the following fish have been included within the tonnage of Pelagic fish: Chirocentrus, Dil Sardine, Sardines, Hilla, Flying fish. Pibbon fish Caranuds, Mackerel, Seerfish etc. Demersal: includes : cels, catfishes, Linard fishes, Red mullets.

# TABLE 111

Lectarine, Soles, Prawns, lobsters and chephalopode etc. crustacean fisheries are rich in Gujarat and Maharashtra upto 50 metre depth, while they are impoortant between 50 metre and 200 metre depth in Goa, Karnataka, Kerala, Orissa and W.Bengal. The Chephaloped fishery has greater potential upto 50 metre depth, are richerst in Goa, Karnataka and Kerala, while between 50 metre and 200 metre depth they are richer in Andhra and Lakshadweep (Kundra P, 1984). Important, constitutent of crustacean fisheries an Indian Coastal water are Prawns. The average annual catch, of prowns have been at :

West	Coast	-	Gujarat	4707	Tonnes	
			Maharastra	80060	, ,	•
			Karnataka	8192	,,	
			Kerala	50659	, ,	
East	Coast		Andhra Pradesh	8643	ş 2	
			Tamil Nadu	5770	» »	

The catch of crustaceans other than prawns is meagre. The best prawn fishing is in Kerala. There has been considerable increase in prawn fishery off the Maharashtra Coast. The near coast fisheries have reached (for most fish) a maximum sustainable levelalong the Malabar and the Maharashtra Coasts. The productions of ,ollusos eg oysters, clams etc is primarily from brackish water adquaculture. The total landings of Lobsters in 1985 were 20,300 tonne. The tonnage expected of cephalopods was 15,000tonnes. There i. some localised seasonal loste fishery along the south west coast of Kerala and Southern Tamil Nadu. The fishery resources may be classified into following catagories:

- 1. Marine Fisheries
- 2. Fresh water Fishereies
- 3. Esturine Fisheries
- 4. Pearl Fisheries
- 5. Chank Fisheries

Sea fishing has been an occupation with the coastab people of India from time immemorial, forming an integral part of the country's maritime heritage. Indian waters possess 12 rich fishing grounds in Coastal area viz.

- 1. West Bengal and Orissa Coast
- Andhra Coast : South of Gopalpur to north of Visakhapatnam.
- 3. Andhra Coast: Vishakhapatnam to Masulipatnam.
- 4, Andhra Coast: South of Masulipatnam to north of Pulice lake.
- 5. Coromandel Coast: Lake Pulicat to Cuddalore.
- 6. Coromandel Coast: South Cuddalore to Devipatnam.
- Palk bay and Gulf of Mannar: South of Devipatnam to North of Cape camarine.
- Kerala and South Malabar: Cape Camarine to Pannai River.

Malabar abd South Kanas : North Ponnai to Mangalore.
 Konkan Coast: North of Mangalore to South of Patnagiri.

- 11. Maharashtre and Gujarat Coast: Ratnagiri to Broach Coast.
- 12. Kathiawar or Saurashtra Coast.

These fishing areas are rich in marine resources in the form of marine algae, fish and other edible animals. ሞክስ fishereies are mainly confined to 16 KMS. marine from the poast and is carried on within the depth of 20 metres in the sea. It is estimated that 74 persent of the fishing 'anding' are from the west coast, and 26 present from the east coast. The fishing season in the west coast is from september to february and generally extends upto march. The higher fish production. on this coast is attributed to the broad continental shelf, the oceanic character of its water. Indian coastal zone waters have a more pronounced seasona? cycle and higher phosphate and nitrate containts, resul ing greater plankton productivity. The major fisheries like in the Sardines, Mackeral and prawns are almost confined to the west coast there Karala contributes about 36 persent of the Indian catch. On the eastern coast fishing season total starts from July to October on the Andhra Coast and from September to April on the Coromandel Coast. On this CORST οf shorter north coast monsoon winds are moderate and the duration that is why the circulation of water on this coart pronounced. Due to occurence of large rivers and is less coastal lakes such as the Chilka and Plicat, has provided for esturaine fisheries. Here Tamil Nadu ard scope Pondicherry contribute 16 persent of the total catch follower

by Andhra Pradesh (8 persent), West Bengal and Orissa (33) and Andman and Nikhobar islands (0.1 persent).

Throughout along the entire coast and the coastal canal systems resturaine fisheries are confined to the esturaines, backwaters, brackish water lakes, tidal creeks, landons, inundated areas swarmps. The estuarines and backwater are highly productive areas because as enriched drainage from land, influx of nutrients. The fishes constitutioning the the estuarine fisheries in India are mostly marine species can withstand variations in salinity. Important that ameng are: Milk Fish, Cat Fishes, Hilsa, Perches etc. them The estuaries as an ecosystem, undergo dynamic stresses, mainly brought about by salinity changes and other physio-chemica? This is due to varying intensities of fresh water factors. discharges in different seasons and tidal fluctuation throughout the year. That is why only a few species of high commercial value aree found.

Many species of pearls are found in Indian Coastal Zonr ٥f Pearls of high value are obtained from pearl-systems. these several species, PRINCTADA VULGARISis by for the common and most important. This species is widely distributed in Gulf of Kutch, Gulf of Mannar and the Palk Bay. Tho the Pearl-oysters of the east coast are more extensive and productive than those of the west ceast. In east coast it extends from cape camarine to Milkarai. The most productive region in the central zone near Tuticorin. Here excellent quality of Oriental Poarls or the Lingha Pearls is found.

 $\mathbf{61}$ 

Pearl-Oyeters are usually found on the ridges of rocks on dead corals forming extensive pearl banks at a depth of 18-00 metres and a distance of 15 km from the shore.

Charks are gregarious in nature. They are marine animals occurring in large numbers on muddy sand bottom upto 13 metres in depth in Tirunelveli, Ramanathpuram, Thanjavur, South Arcot, Chingleput and Nellore districts on the east coast and in Kerala and Sowrashtra on the west coast. The vorieties of chunks commendially recognised are Tutikuada Tirunelveli, Duaui from from Travancore, Ramessari from Rameswaram, Surati from Sawrashtra, Gharbaki from Point calimere to Madras and Dhola from different places. Chunk are widely used as a trumpet in temple. Shell is used in making of incense sticks and bangles and other ornamental articles.

(11) <u>Mariculature</u> : There is vost scope for using the backwaters and estuaries 'ong the coast of India for forming of aquatic plants and animals. The area under brackish water culture in India is estimated at about 12,000 hectare. The total area of coastal saline surface is 118 million hectare. The table IV gives the area of brackish water and estumines it is being practised on a small so 'e in the enclosed backwater and estuarine areas of Kerala, Karnataka and West Bongal. The culture is largely based on traditional method of trapping the jeveniles of prawns and fishes brought in by the tidal currents into the enclosed areas. The embanded brackish water fisheries in Malabar have been set up in the

## TABLE IV

## AREA OF BRACKISH WATER AND ESTUARIES

State	Brackish Water (in thousand acres)	Estuery ( (in thousand acres)
Gujarat	920	000
Kerala	500	100
Maharashtra	200	100
Karnətaka	200	50
Goa	-	30

Source: Study on co-operation for Development in South Asia, Indian Council of World Affairs, New Delhi, February 1983. low lying paddy fields known as Pakkali fields. Prawns, mullets and chromides are important here. The Chilka lake is an open shallow brackish water lake. Import of catches are catla, rohan, mullet, etc.

The total production of fish and prawns from aquaculture practice is about 10,000 tonnes. Table V shows the brackis! water areas under cultivation in four states of India and the total areas available for cultivation in nine maritime states and the existing annual production from mariculture. It is clear from Table that only a small percentage of the total area is being cultivated at present. The potential in this sector appears to be most promising and by the year 2000 the annual production of 4 million tonnes (2.5 from coastal and 1.5 from fresh-water areas) appears to be within reach.(Qasim S Z,1984).

Coarl Reef: In the process of making a resource inventory of the Indian Coastal Zone one should and must include the important living communities i.e. of course coar1 reef. reef are among the most biologically productive Coral taxonomically diverse and aesthetically very important living organism. While their marine occurrence provides much needed protection for the coastline forms waves, their biologicaly productivity yields a multitutde of founa and flora dependent. the coral-reef eosystem. It also enhance the tourist on Main sight of coral reef are the Atolls of inducting. Laccadives and on some of the island of Andaman and Nicobar.

## TABLE V

## AREA UNDER BRACKISH WATER AND CULTIVATION

# IN COASTAL STATES OF INDIA.

State	Potential area available for culture (in hectre	under culture	<b>Producti</b> on
Gujarat	376000	88	N. A
Maharashtra	B1000	-	-
Gob	19000	_	-
Karnataka	8000	4800	1000
Kerala	243000	5700	6000*
Tamil Nadu	00003	-	-
Andbra Prade	rsh 200000	-	
Oriosa	299000	-	-
West Bengal	405000	20000	3000
Total	1711000	30588	10000

\*include: Paddy-fields
Source : S.Z Ruasim. A technological forecast of ocean research
and development in India .(9);

(iv)Seaweeds: In Indian Coastal resources seaweeds are one of the important living resources. It is **exploited** by for fond, animal feed, fertilizers and for chimicals nan and pharmaceutical products. The total marine algal yield of the world have been estimated as 172,000 tonnes per year. Of this, India contributes only 1.09 percent of the total (Table The demand for agarophytes and alginophytes by industry VI). in India and abroad is increasing very rapidly. Table VIT the total seaweed leveling in India. In India on19 shows during last twenty years seaweed based industries have been developed. Here natural regeneration in the weeds is not fast enough to meet the demand. That is why only way to generate extra resource is by cultivation of seaweed on ropes and wooden frames.

V Drugs from the Sea - In India the utilization of mar in plants and animals as a raw material for effective and mafe daugs and pharmaceutical is of recent origin. Of the 100 or more Organisms that have ben screened so far, forty two bar given promising results. Studies in India indicate that all those species of marine algae that exhibit antifertil 'y properties way also contain prostaglandings. Researches in this field and also on the cultures of marine bacteria, fungi, yeast etc., will advance considerably during the next two decades for the production of bioactive substances.

(R) <u>Men-living Pesources</u>: There are mainly three kinds of mineral recources are found on the Indian Coastal Zone

### TABLE VI

# ANNUAL YIELD OF MARINE ALGAE FROM DIFFERENT COUNTRIES AS A PERCENTAGE OF TOTAL WORLD PRODUCTION

	Annual Yield (%)
Japan	62.26
Republic of Korea	10.63
Norway	9.27
Carada	4,37
Mexico	3.52
Argentina	3.09
United Kingdom	3.09
India	1.09
France	1.09
Spain	1.08
West African countries	C.45
Madagascar	0.04
Unites States	0.02
	100

Source - S.7 Oussim. A technological forecast of ocean research and development in India, 1983

### TABLE VII

# TOTAL SEAWEED LANDINGS IN INDIA

Area Annual Yield (in tonnes) -----Gujorat 3000 Maharashtra 6000 Goa 1000 Karnataka Negligible Kerala Not known Tamil Nadu 5000 Andra Pradesh Not Known Drisso (Chilka lake) 5 Not Known West Bengal Andaman and Nicobar Islands Not Known Laksha dweep Islands Not Known Source: S.Z Qasim ,, A technological forecast of ocean research and development in India . 1983

.

The; are:

1. Terrígenous Deposit

2. Biogenous Deposit

3. Chemogenous Deposit

# (1)<u>Terrigenous mineral deposits</u>: This deposit have been reported to be found in the beaches and the shallow offshore areas of Ratanagiri, Perala, Tamil Nadu and Andbra Pradoch and also in Orissa coast. Terrigenous deposits are also known as placer deposit. A placer deposit in an accumulation of minerals grains concentrated ìn by sedimentary processes, commonly in the ancient beaches or steam beds. These grains are derived from the breakdown of colid rock by weathering and they may contain 901 °, titanium, and other important minerals. In simple words we can say that rivers and underground water carrying minerals as suspended water deposit those on the deltas or near the shore. From these, currents, wind and wave action spread them out. Such deposits are known as placer deposits. Minerale placers along the seashores, usually known as black rand, occur in manyl alitics along the Indian Coast. Occurance of heavy mineral ise black cand are reported from many localities of the Indian coast, which contain ilmenite. rutile zircon, magnetite, monazite, garnet, kyanite and tir in significant propertions for economic exploration.

Deposits on the west coast are largely concentrated as high-grade beach and low-grade dume deposits, extending from Kanyakumari to the Maharashira coast with interruption in

between. These deposits mainly contains ilmenite, rutile zircon and monazite with varying proportions of magnetite and garnet (Qasim S.Z. 1984). Placer deposits of iron, titanium, gold etc have been located particularly off the Ratnagiri and the Kerala Coasts. Cassiterite (tin rich) sand has been located near the Lakshadwoop archipelago. There 010 indecations of deposits of diamonds and uranium off the Past phast. Rare earths and Titanium have been extracted from many years. In India most of the terrigenous deposits occur along the coast of Kerala between Quilon and Cape Camarine. The terrigenous deposits in the black sands are estimated tc contain, 17 million tonnes of ilmenite, 1 million tonne of rutile, 1.2 million tonnes of zircon and 0.2 million tonne of monazite. Along the coast from Ratnagiri to Vengurla (200 KND, there is heavy mineral content in sand, reckoned at from 7 to 81 persent of magnetite, ilmenite, hornblande, augite etc. Similar beach deposits with varying proportion of monazite, ilmenite, ziron and garnet have been reported fre Tirnelveli, Ramnad, Tanjore (Tamil Nadu), Vishakhapatuam, Yarada, Rhimunipatham (Andhra Pridech) — 3 the Coastal aress of Onirsa. The total resources of ilemenite are estimated to 138 million tonnes (1987) while the production in 164 br thrusand topped (Siddique, 1984). The 25 KM stretch along the coast from Neendakara to Kayankulam of Kerala is supposed to have the richest deposit of offshore minerals. The showed sand occured in the southern part, silty sand in the central part and a mixture of sand silt and clay in the north.

(Rao.F. 1968). Along the Konkan coast probable reserves of ilmenite is about 25 million tonnes. The extensive survey indicates that the onshore ilmenite placers are confined to a narrow coastal tract about a KM wide. The known reserves of heavy mineral placers are not as extensive on the east coast as on the west coast.

Sand and gravel are increasingly being exploited from continental shelves for construction work. Worldwide the offshore mining of sand and gravel currently exceeds offshore production of all non-fuel minerals in both value and volume. (camp.M.A. 1984). But sand and gravel being a low cost material, their mining from offshore has to compete with onshore deposits. This is likely to be posible in such coastal areas those have large urban centres and intense building activities. In India, such a demand of sand gravel has not arison. Such suitable deposits do not occur in the vicinity of Bombay, while heavy populated areas of Keral and Urban centres of Cochin, Madras, Visakhapatnam and the Coloutta have extensive sand deposits in offshore areas which may be useful for exploitation.

Mineral placers are also reported on the coastal traof many courtries in the world. However, economically, exploitable deposits are known only (nom the beaches and the shelf of Australia and India (nutile, zircon), and Brazil (monizite and ilmenite). As time passes the importance and value of terrigenous minerals will go on increasing and by the turn of this century they will probably be exploited extensively.

(2) <u>Biogeneous deposit</u>: The biogeneous group includer calcareous sands, coral reef oozes etc. The Indian coast preserves the corals on shallow banks and on the continental shelves. Oozes are found in the deep sea. Materials are continuously formed, due to the prolonged biological activities of the Organism living in the oceans.<sup>4</sup> After hundreds of years they are deposited in the mineral form<sup>4</sup>. The coral and shell deposits are calcareous in the mineral forms of either aragonite or calcite.

Deposites of shell, corals and calcareous sands occuring in coastal areas have been utilised on a small scal from carly historical times for working of whiting and lime for local construction uses. (Chaterji . G .1968). These day: they are used on large scale for cement and chemicals. The known deposits are in the Gulf of Kutch and in the best vembanad lake of Kerala. The present production from the two areas is over one million tonnes. The reserves have been estimated to be 1.7 to 2.5 million tonnes in the Vembanad lake, 0.4 to 0.5 million tonne in the Kadarundi and about 1.0 million toppe in the lower reaches of the Dullet and Thathapatti rivers. Nodule: of barium and phosphate and biogeneous deposits have been observed in the Lakshadweer region, Andaman sea, Gulf of mannar and Palk straits. Deposits of corals and shell sanads occuring in relatively shallow areas in the lagoons of the Laccadive island, in the Andman Island, and in the Gulf of Mannar and the Palk straits

appear to be promising.

In Indian coastal more, relict colitic and biogeneous sands, are found on the middle ad outer shelves. Western shelf extends almost as a continous middle strip from the Gulf of Kutch to the vicinity of Mangalore. On the eastern shelf only the occurance off Visakhapatnam consists of relict carbonate i.v. Politic and biogenrous sand (siddique, 1979). Siddique and Ramimanickam (1979) printed out that on the Kokan, Karnataka and Kerala lack limestone deposit, it woold convenient to use the biogeneous residuce in the ne -Laccadive, Recently VenKataramanugar Santhanam and Sukumanan (1981) studying the coral recurred off Tuticorin, identified 20 species along the reefs and offshore islands. Above 10,000 tonnes of lime is extracted annually from these reefg and their exploitation is already adversely affecting the islands and their local fisheries, but measures have been taken for their conservation (Vankataramanujam, K. 1981). Regarding ornamental and semi-precious stones. India is becoming increasingly important as a supplier of ornamental chells and the exports have risen many fold (Charlier 1917) In 1988 India become one of the leading exports of Jewels and ctotet.

chemogenous deposits: It formed due to rapid chemical reaction inside the sea. Of the sixty elements presen in sea-water, only six are recovered common fally. These are sodius Chloride in the form of common salt, magnesium in the form of it, compound, bromine, calcium (Gypsum). Owing to its low concentration, it is not considered econor cal. However, it is possible to recover pota fium from bitterns. Efforts are being made to recover many useful element commercially, namely iodine, uranium and gold from sea-water. Recently, a commercial process for the recovery of uranium from sea-water have been reported. It is almost certain that research in this field will accelerate considerably and very large number of element will be recovered from sea-water in commercial quantities by the year 2000.

Chemogenous deposits is reported from the ocean floor in the vicinity of the Indian coasts, particularly off the west coast, and Andaman and Laccadive islands in the form of barium nodules. At present there is little interest in the exploration of barium nodules due to their being a low price comodity. The concretions are mainly composed of barium sulphate, with a small protion of calcium and strongium sulphate. Phosphate nodules are found on off North Andamar. With respect to production and reserve of phosphate rock, India is holding 13th position in the world with production of 0.6 million tonne; and an estimated reserve of 108 million tonnes. They occur in water depths ranging from 50 to 1000 Sample of halogene phosphonistes of the western meters. continental margin of India consists of algal and oolit' limestones were recovered from depths ranging from 70 to 150 m, from Saurashtra to Kerala . In this group minerals present in order of abundance are high magnesium calcite, francol. ' , quartz, feldspar and aragonite. Gypsum crystals have been

found in the inner shelf silty clay, silt off the Mahashty coast between Vengurla and Bombay. Generally these occur and enhedral single or twinned crystals of selenite. In the form of disolved minerals only common salt is very important. It is extracted from seawater in different coastal are Sodium and Chlorine are in the form of common salt.

<u>Oil and Nitural Gac</u>: India has meanle a major effort to increase its Oil exploration and development capablities in the coming years. The effort is likely to increase rapidly. Though the present activities, related to offshore production of Oil and gas are confined to Bombay High arris, the apploration activities are intensively going on, both on the east and west coasts. India.

The continental shelf around India upto a depth of 200 m

2

with an area of around 452,000 km can have a **potent**ial reserve of 1 billion tonnes of Oil and 271 bcm approximately of natural gas . The proven reserve of Dil, as of now is 510 MT which includes both onshore and offshore deposits. Upto 1925-26 the offshore and onshore Oil fields have yielded shout 9.4 and 20.8 million tonnes of crude petrolium response viely (Table VIII). But it is evident form the table VIII that after 1984-85 the mate of production were reduced a very slow increasing order. Before 1980-81 and 1 onl∵ drilling was important but after that off chere onshore production have been dominating widely.

In Indian Coastal Zone on Gujarat Coast the probable reserves of petrolium has been estimated in 1985 at some 80

# TABLE VIII

CRUDE OIL PRODUCTRION (In million tonnes)						
Years	On shore	Offshore	Total			
1950-51	0.26	-	0.26			
1960-61	0,45	-	0.45			
1970-71	6.8	-	6.8			
1975-76	8.4	-	8.4			
1980-81	5,5	5.0	10.5			
1981-82	e. 2	8.0	16.2			
ربه – 2 مربا	<b>9</b> . 0	12.9	21.1			
1983-84	8.6	17.4	26.0			
1994-85	8.9	20.1	29.0			
1985-86	9.4	28.8	30.2			
1986-87+	ġ.9	26.6	30.5			
·····	<b></b>					
* Provisio	nal	ı				
Source : Ed	conomic Survey	1987-88 , Gove	rnment of India			

million tonnes. The potential reserve in Bombay high is supposed to be 230.53 million tonnes of crude oil. Out at which the 1980 production was 4.5 million tonnes, thus avia more than Ps.300 crores of foreign exchange per year (India Year Book, 1984). In terms is percentage from other bource Bombay contributes 48% to the total production in 1930 fallowed by Gujarat 40 percent (Hurwood, D.L., 1991). Recently ONGC have formed many new offshore oil bearing structures in South-southwest of Bombay, in Gulf of Cambay in Gujrat, coast of Portonova town. The new structure whick yielded hydro carbons in the first well drilled was offshore Andaman and Nicobar structure where gas was found. - OIf obtained the service of Atwood Oceanics Ltd for drilling it its offfshore concession area in the coast of Orissa.

India is very fortunate to have discovered natural gas offshore at Abdaman Nicobar islands, West Coast of the Gr of Combay and Kutch, in the coastal regions. From other source, the reserve potential of natural gas calculated or India amounts to 351.5 billion cubic meters out of which the offshore bring 270.56 bem and onshore about 80.95 bem in 1980. The real production in the same year amounted to 14.60 bems. Viewing statewise it beems that Gujarat along contributes the 48 percent of the total India production and Bombay 21 percent. In 1981 and 1982 total production of natural gas were 19.57 and 24.12 bem respectively. But in 1984-85 the production of natural gas have gone upto 35.97 mem, of which onshore and offshore production were 15.78 and

## TABLE IX

EXPLORATION AND PRODUCT	<u>ION OF CRUCE</u> 1984-85	<u>OIL AND NA</u>	TURAL GAS IN
Unit	ONGC	0IL	Total
1. Drilling (1000 meters	616.1	120.0	736.1
of which) onshore	369.5	106.5	476.0
offshore	245.6	13.5	260.1
2.Crude Oil	26.6	3.0	25.6
(Production in million			,
tonnes) of which			
Onshore	6.3	3.0	9.3
Offshore	20.9	-	20.3
3.Gas supply	26.5	7.32	33.97
(million cubic meters)			
of which			
Onshore	8.46	7.32	15.78
Ofshore	18.19	-	18.19

Source : Petrolium Economist Feb 1926, Vol & III

18.19 mcm respectively (TABLE IX). Pedegily ONGC discovered gas in the Dahej structure in the Gujarat State and Opens prospects in Shoal areas of the Gulf of Cambay.

Energy <u>Resource:</u> Ocean is a store house of energy dve  $\pm \alpha$ solar influx, Exploitable energy exists in the form c f salinity and temperature difference. Possibilities of power generation utilizing salinity or thermal gradients across the surface water - deepwater front have been studied theoretically, but no such power generation have yet been put into practice. There are many other cheaper methods. including the use of tidal energy. High tide builds **UD** head of water in a reservoir which, when draining out at low tide, gives rise to hydro-electric power. The method 15 economical if tides are paetty hight. In India, such tides (6 meters) occurs only near the Saurashtra Coast, and schemes are under study for using these. Tidal power plants can be utilized for with recreational facilities and aquaculture. - 7 is under investigation in this connection project at the Central Water and Power Reaserch Station at Pune. At present electric generation is utilized in a generator off Madra: Harbour for operating a marker light.

Thus with the above discription it is evident that India has vast coastal resources. But still many among them is not being used. Some are being used moderatly while some in negligeble amount. So there is a vast scope to develop appropriate management and development measures.

#### REFERENCE

- 1. Qasim S.Z ; <u>A technological forecast of ocean</u> research and development in India, 1983 P.143.
- <u>FAO</u> Year Book of Fishery Statistics: Catches and landings, Vol 42 (Rome, 1986).
- Rahmatullab Khan, "Ocean resources development India': options". <u>Indian Journal Of International Law</u> Vol 21 1982, P. 451.
- Manjula Shyam, "the emerging Fisheries Regime Implications for India", <u>ocean Development</u> <u>And</u> <u>International Law Journal</u>, Vol 8, no-1, P.433.
- 5. Kundra, P "food from the sea potentials and prospects," paper presented at national symposium on " the ocean realities and Prospects" (New Delhi 26-28 March 1984).
- The wealth of India", <u>Raw materials</u> val IV, (CSIR, New Delhi, 1962).
- Siddique H.M. 1979 "offshore Tlemenite placers of Ratnagiri, Kokan Coast, Maharashtra, India" <u>Maritime</u> <u>Mining</u> 2" (1-2) P. 93.
- Siddique H.M. 1984 "Superficial Mineral Deposits of the Indian Ocean", deep sea Research, 30 (6-8A) P. 766.
   Rao.P "Sediments of the near shore region off Needakari, Kayankulam Coast and Ashtamudi and Volta estries Kerala, India", <u>Bulletin of NIS</u>, (India, 1968);

No. 38, P. 551.

- 10. Camp M.A. "Non-living EEZ Besouce: Minerals, oils and Gas" <u>Oceanus</u> 1984/85, 27 (4) P. 30.
- 11. Chatarji G, "Exploration for Minerals on the Continental Margin of India- An appraisal of the existing data" <u>Bulletin of NIS of India</u> (India 1968), No. 38, part 1. P.554.
- 12. Siddidue H.M. "Surfacial mineral deposits of the continental shelf of India" Documents B.R.G.M. 1979, 7, P.246.
- 13. Venkatarmanujam, K, 1981, "coral resources of Tuticoria and methids of their conservation", The reef and manproceeding of the Fourth International Coral recsymposium P.P 259-262.
- Charlier, R.H. "Water Energy and Nonliving Ocean Pesources" <u>Ocean Year Book</u>, 1983, P. 791.
- 15. Aasim S.Z "Mining of phosphorits resources from the Indian Continental shelf will help food production". <u>Journal of Mines, Metals and Fuel</u>, (Indian Mining, 1982) Annual Review P.232.
- 16. Sen Gupta, R and Qasim, S.Z, "Petrolium its present and future". <u>Mahasagar</u> 1985, 13(2) P. 87-88.
- 17. India Year Book 1984.
- 18. Hurwood, D.L. Ocean Thermal Energy: Potentials and Pitfalls, <u>Ocean Development and International Law</u>, 1981, P.2, 43.2.
- 19. Times of India Directory Year Book 1984, P. 161.

CHAPTER V

.

# COMPONENTS OF COATAL ZONE DEVELOPMENT AND MANAGEMENT

#### CHAPTER V

# Components of Coastal Zone Development and Manamgement

In a region of coastal zone a very complex and fragile problem exists. Here issues and conflicts over environmental protection, urban development and utilization of resources for the satisfaction of basic human needs are involved. These issues and conflicts directly affect on a social, economic, techological and other levels of the nation as a political entity. Resolution of the problem situation requires an unified management approach and here an attempt towards a rational approach is being made.

The public awareness about the consequences of continuining mismanagement of vital resosurces has surfaced The coastal zone is a major sector of the national itself. environment with potentical resosurces. It is particularly recognized by the public as a vital national resource requiring skilled management to solve the critical problems. These problems stem from the multiple use of coastal The manner and rate of resource utilization may resources. affect the stability of constituent geological, biological and meteorological subsystem. The many and diverse human activities involved in the use of the coartal zone constitute impossing, excessive and competitive demands on the limited resources. Consequently they often critically affect regional ecological systems. The rational utilization of

natural resources must modify the environment to some degree. Problems of the Coastal Zone: Many of the uses of th coastal zone and a large share of the issues and problems, involve the biological resources. Biologically, the coatal zone is unique and of spacial importance. It is a region of. high biological productivity due to a number very οf physical processes. Nutrient chemicals such as phosphate, nitrate and biologically important trace elements, reach the inshore margin of the sea from the land by rivers and other of runoff. This coastal zone is a region of most form intense interaction from a few Kilometers back of the beach to roughtly 15 to 25 Kilometers offshore. From a biological view point we can not regard this zone as isolated from the regions of either the land or the sea because of migratory many of its organism. In this zone of natural nature of are immence influences οf the biotic process there activities.

The rapid growth of the human population in and immediately adjecent to the coastal zone is well known. Growing population demands more and more goods, services and The multiplicity of human activities in the amenities. coastal zone has been increasing day by day like production industrial goods, services, recreation anđ food and οf others. Alongwith these, disposal of waste materials of our industrial establishments affect the organism of the urban and shore in multiple ways. To put it simply it can be sea stated that man is a new and potentially violently disriptive

element of the ecological regime of the coastal zone.

the central problem is to decide what ecological Thus revisions and adjustment are desirable from the standpoint of welfare of mankind and how they can the long range 0 classification of man's uses of constal attained. Some resources will be helpful to understand the problems. In this context following classification have been suggested by Milner B. S. (1969).

1. Direct uses of living resources.

- a. Extractive use for food and other marine products i.e. commercial fisheries and aquaculture.
- Extractive use for recreation like sportfishing and hunting.
- c. Non- extractive use : Observation for recreation, observation for science and education.
- Other uses of the coastal zone that importantly depend on the biota.
- a. Waste disposal biodegradable wastes
- b. Biological extraction of inorganic materials.
- Human activities that incidently affect or are affected by the biota.
- a. Use of marginal lands.
- b. Solid waste disposal and sanitary fill.

c. Building sites.

d. Airports

e Harbour Construction

f. Modification of shoreline for recreation.

g. Beach erosion and maintenance.

h. Waste disposal - nonbiodegradable wastes.

i. Occan shipping.

j. Other forms of transportation as pip e line etc.

k. Power generation

1. Ocean mining.

I. Hard minerals and construction materials.

II. Petrolium and natural gas.

m. Communication

n. Nilitary defence.

These kinds of coastal uses vary from state to state due to varying coastal population their needs, resource potentical and level of economic and technological development. The over and under use of coastal resources leads to many problem.

Indian context it has been found that coastal Τn the problems are almost same as in other temperate countries. According to S.Z. Qasim and Sengupta (1980), 25 percent of population live in roughly 6000 km long coastline ٥f India. Rivers flow ing through the country add huge quantities of fresh water and polluted waters to the sea around India. As per the latest figure available, it may now reach 170 million persons. In India urbanization and growth of industries along the coast are increasing rapidly. This has become the cause for producing large quantities of waste

water. Detailed studies have been carried out at several place along the India coast by many agencies. It has been found that waste disposal varried from a few thousdand in case of some industries to a few thousand million literes per day as in the case of Bombay Municipal Corporation. In India are roughly 31 medium and large urban there centeres along where some kind of organised the coast water suply and severage systems exist (Table I & II). The total population ín these area will be around 15 million and growing at an estimated rate of 3 to 5 percent per annum. According to the available (CUPS , 1980) the waste figure water generated mainly from the domestic side in around 1800 MLD with nore than 2/3 being generated in around Bombay. The industries also contribute about 10% of the domestic water, bringing the total waste water flow around 2000 MLD. Samples fish of from the Bombay area bave been found to contain and salt concentration varying from 512-621 mercury nenogrames per gram of fish. While as the acceptable safe for human consumption is 500 gms (illustrated weekly limit 1984). In 1973 Goa beach at Calva was inundated with shods of dying fish. Experts from NCERT confirmed that this has been caused

by arsenic and other toxic chemical discharged from Zuari Agro chemicals 2AC. In the Bisso Reservoir, poisonous ammonia affluent flows without being treated. This in turn due to heavy seepage, pollutes rivers and creeks and kills fishes in them. Marine pollution around Bombay and Calcutta pose a major problem and say assume major proportions with

**8**6

· · ·

TABLE I

11	UATION OF WAS	STE WATEL	R GENERA	TION, COL ES AND TO	LLECTIO DWNS	N AND D	ISPOSAL	IN
0.	State/U.T.	No.of coastal cities*	No.of coastal town*	Total popu- lation (lakhs)	<u>Waste</u> Gene- rated NLD		<u>Flow</u> Treat- ed %	Mode of disposal
1	Andhra Pra <b>des</b> h	3	3	8.6	64	Nil	_Ni1	-
2	Go <b>a,</b> Daman and Díu	-	1	0.6	6	50	50	Estury
3	Gujrat	2	3	6.6	64	81	49	Estuarine and field
ł	Karnataka	i	-	2.2	18	93	93	Estury
•	Kerela	5	4	17.4,	176	30	2	Sea Shore and Estury
•	Maharashtra	3	-	89.1	1275	55	48	Sea Shore and Estury
	Orrisa	1	1	1.9	11	N I 1	Nil	-
	Tamilnadu	3	1	35.2	183	90	26	Sea Shore and Estury
tal		18	13	161.6	1797	50**	37**	<b></b>
 ħ		r mouth	regions					
	*Cit	ies - Po	pulation	n above (	One laki	n <b>Towns</b>	-Popula	tion
		be	etween O.	.5 and 1	lakh			
	**1	aking in	ito accou	int indu	strial (	waste wa	ater al:	50.
5	Bource : Th	ne Oceans	s Relativ	ves and l	Prospec	ts, Sh	arma, 🗄	R.C.
(	(Ed) 1985,33	37						

1

# TABLE II

.

# STATE-WISE DISTRIBUTION OF COASTAL CITIES AND TOWNS

State/U.T.	City	Population (lakhs)	Towns	Population (lakhs)
Andhra Pradesh	Vishkhapatnam	3.6		
hidina iladebii	Kakinada	1.7	Vizianaparam Chirala	0.9
	Machilipatnam	1.2	Ongole	0.6 0.6
	ndoniiipatham	•• 4	ongore	0.6
Goa,Daman and Diu	-	-	Panaji	0.6
Gujrat	Bhavnagar	2.3	Veraval	0.8
44,140	Jannagar	2.3	Valsad	0.8
	- warrayer	E. 1. 1.J	Cambay	0.6
<b>N</b> Z			Cambay	0.8
Karnataka	Mangalore	2.2	-	-
Kerela	Cochin	4.4	Tellichery	0.7
	Trivendram	4.1	Cannanore	0.6
	Calicut	3.6	Kayamkulan	0.6
	Alleppy	i.6	Badagara	0.5
	Quilon	1.3	-	
Naharashtra	Greater Bombay	83.0	-	-
	Thana	2.1	-	-
	Ulhasnagar	4.0	-	-
Orrisa	Berampur	1.2	Puri	0.7
Tamil Nadu	Madras	31.7	Thiru Chedur	0.6
	Tuticorin			
	Cuddalore	1.1	-	~
Total	18	153.2	13	8.4

the increase in industrial activities. According to Financial Express (1974) the 140 mile Asansol- Durgapur Calcutta streach of the Damodar River is found to be one of toxic chemicals and hazordons substance. About 525 million gallone of polluted water enters the Gangi and Damoder river system from the Bengal industrial complex, every day (Competition Master, Jan 1977). The Maharashtra Prevention and Water Pollution Board had decelared 14 river basins, Creeks and coatal areas as water pollution prevention areas among which five are supposed to be badly polluted. The Mula-Mutha river near Pune, the Patal Ganga near Nasic, Kundalika and Ulhas creecks, and coastline off Bombay have been found to be the worst affected. The Thane Mahim and Mahal Cricks flowing through Greater Bombay are believed to beyond redemption (The Times of India, June 17, 1978). be According to Deinzing Aaron (1978), "It has been calculated from observations that the inorganic phosphate content in the near shore areas of the Rombay city have increased water about 50% during the last 20 years. But still in general, damage caused by those sources has not reached alarming situation exept some place where it really has". Indian farmers are using about 34,000 tonnes of  $\mathbf{p}_{s}^{\epsilon}$ sticide. There are about 100,000 tonnes of synthetic detergents which are being by Indian people per year. About 25 percent of these used chemical or their degradetion products are supposed to be find their way into the sea. The sea, especially the near shore zone which are mostly used for food, recreation and

coastal traffic, do not have an unlimited capacity for making pollution ineffective. The result is that the pathogenic organism, b**o**cteria etc harmfull to human health are frequently found in coastal water. These barmful organism may have the following possible origin like food, paper tanning, textile, dairy, chemical, atomic palnts, power plants. animal husbandry and other industrial and agricultural activities. According to Indiancoucil of world affairs report on South Asia, (Feb 1983) pathogenic bacteria from cattle, sheep, pig etc, eg <u>Salmonella or</u> <u>Dister</u>ia are parasites liable to contaminate coastal water. DDT waste passing from land to the sea cause contamination, producing marked effects on animal life. Nuclear energy plants and chemical industry, where wastes with or without treatment are passed out to the sea, can cause heavy metal and radioactive pollution. So research and development has to be carried out to determine human tolerance limits for the intake of contaminants in marine produce.

Another polutant is petrolium & its products. Dwivedi SN & Desai (1974) state that, "It may be inferred that the increase in the deposition of tar-ball on the beaches is due to an increase in shipping and because of increasing movement of crude oil along Indian coastline,". India has a good deal of international navigation engaged in the carriage of oil cargoes and other pollution passes near it shores. About 750 million tonnes of oil is tranported from the Gulf contries across the Arabian sea to far East, Japan and to western

countries. The average annual oil spill in the sea is estimated to be 3 million tonnes. Dissolved petrolium or hydrocarbon concentrates in the sea water. About 750-1000 tonnes of this material are deposited every year during the monsoon months on the beaches along the west coast of India.

Coral ecosytstem are of vital significance for local coastal communities. In the coastal coral island region, repeated removals of corals for the production of 'ime in destroying local fishery. Haphazard construction of dams has blocked the the passege of migrating fish and destroyed some habitates of fish. Due to lake of required technological development fishing is restricted to mainly on shore area upto 10 fathoms of Indian coast. Over fishing population same area is effecting the viability of the fishing the industry under developed infrastructure, inadiquate fishing equipment and haphagrand management systems are some important set back of India coastal fishing. Over fishing to the extent of near exhaution point has depleted many coastal Much harm has been caused in coastal fishing by areas. cities, industrial waste, hazords terrigenous sewage from materials etc. These materials pollute coastal water, kill the fish food like Planktone & Niketone and make water fish hatching. Under developed poiso nous for port facilities are also a main negative aspect of the coastal fishing and other activities.

<u>Coastal Erosion</u> : Coastal erosion is an serious problem throughout the world both in developing and developed countries. Some degree of coastal erosion is experienced in almost all of the more than 125 countries that have coastline. According to Amstrong & Kuretch (1979) "The social and economic consequences of coastal erosion can be substantial in many cases. It may come displacement of a whole community". The economic consquences of coastal erosion is loss of land and property. It creates quite severe problem in those countries where the coastal area contributes to a major part of the national income. As coastline becomes more and more developed, the erosion problems increase in magnitude.

India it is a problem of great magnitude on the In Kerala & Karnataka shore. In Indian coastal zone a vacto arable land and settlements have crumbled into the sea. "Tradition tells of a church carried out to sea some hundred y ards west of Vypeen on the north bank of the Cochin river, there is no doubt that the sea now covers what was once the site of the tomb of the Arab Prist, Shaikh Mannu Koya" (Dist . Gazattears). On the all alluvial east coast also certain stretches of the shore and particulary subject to marine erosion by the strong N.E. Monsoon striking the shore transversly. As far example town of Mahablipuram is said to have been overwhelmed by marine erosion. According to Pascoe, E.H.A, (1964), "North of Karaikal, erosion of the beach at Tranqueber is well attested by old recrods, as well as the destruction of an old pagoda, whose eastern gate tower had been partially destroyed in 1859".

When we look into the problems of coastal erosion it 1 very much require to know, what are the causes and factor behind that a prpoer control it so management can he suggested. The ultimate agents responsible for removal and deposition of coastal matarials are water and wind. Any working of these agents may variation in the lead to difference in the rate of removal and deposition and there by coastal erosion. Coastal erosion can be classified into to two types i.e. natural and man induced erosion. Natural erosion is related with sediment supply and coastal processes. like corrasion, abrassion, solution, hydrolic action etc. Excet these meterological and oceanographic conditions nature waves, current and tides are also οf important factors of natural erosion. Any variation in one of these factors and processes cause the shoreline to dayance or retreat.

On the other hand Man-induced erosion is caused by wan's interference with natural coastal processes. According to a report of DIESA of UN (1982) human activities are classified under following headings in accordance with physical distance from the shore:

- A. Upland actitivities
  - 1. River dam construction
  - 2. Sand and gravel mining from river beds.
  - 3. Drainage system alteration.
- B. On the shore activities
  - 1. Devegetation and farming
  - 2. Gand and gravel mining on the beach

- 3. Construction near the shore
- 4. Construction on the beach
- Sludge disposal

C. Near-shore activities in the water

- 1. Offshore sand and gravel mining
- 2. Construction
- 3. Inlet Stabilization
- 4. Dredging

Thus sectoral activities in connection with agriculture, mining, industry, construction, transportation, power generation, trade and commerse, settlement etc may contribute to erosion situation.

#### Management and development:

Erosion - control of coastal erosion is an important issue in the context of efficient development and management of coastal areas. There are a variety of ways by which coastal erosion can be controlled or the unfavourable result of erosion contained. Except traditional technalogies some recent solution techniques have also been developed and being developed. A number of approaches have been suggested to deal with this problem.

A. General Coastal Environment Assessment Methou: Thi: approach is suitable for an overall coastal area development and management. It includes a wide variety of data inputs regarding the nature and distribution of natural environment, land and water capability and man's impect or

the coastal zone. This is a multipurpose exercise but exemplifies an efficient erosion determination methodology. Β. None Structural Method: Most of the non-structural methods are management tools primarily used to regulate or lesson the problem caused by erosion. This method is grouped as active and passive methods. Active methods require physical alterations and engineering works like construction moving structures and Vegetative measure of erosion ٥f On the other hand passive method require no control etc. physical alternation or engine ring works. It follows landuse control measurs. This is being done by permitting only those land uses requiring waterfront sites to occu py coastal. That land use can able 'to resist with erosion, lands. coastal floodings and storm damage etc. This method also suggest that all new construction to be placed a safe distance from the shore-line. This shoreline here is technically called set-back lines.

Structural and Engineering Method: In this method С, † ` ⊖ shoreline is to be made harden so that it may become more resistant to erosion. Some important examples of this structure are Sea-walls, revectments and bulkheads etc. Other measur is Beach Nourishment. The most economical solution to problems of shore erosion may often by period' transfer of sand. Beach norishment will also benefit down drift shore are as littoral transport carries sand to them. Dune construction and stabilization methad may be suggested control erosion. By artificially developing plant to

communities over dune, man can stabilize dunes and  $hel_{i}$  retard erosion.

Benefit from the coastal erosion are as finicial, social and environmental. The financial benefit from control management are the income from economic activities protected. Such measurs also increase employment opportunities. and give protection from hazards to life and health. These will altimately helpful to increase environmental, cultural and aesthetic interest. Some Indian Institution engaged ŗ information and research activities on erosional control AY1/

- Beach Erosion Control Board Central Water Commission, Govt. of India, New Delhi.
- 2. Beach Erosion Control office Govt. of Kerala.
- Coastal Engineering Research Center, central water and power research station, Pune.
- 4. National Institute of Ocenography, Goa.

Waste Water Disposal <u>and Management:</u> One of the most important problem of the coastal zone is waste water The selection of disposal sites should be made disposal. a way so as to minimise the interference with insuch the activities and adverse impact on environment. The other characteristics such as density distribution A11 1 physical movements of the marine environment influence 11. water spreading, transport and disperson of the waste. Hence. hydrographic studies with its seasonal variability become important aspect. The meteorological data collection we ] ] also be important for a proper interpretation of the physical oceanographic parameters and to asses the effect of wind draft. The chemical aspects are studied to establish bare line water quality and to monitor the possible impact on the medium after disposal. The biological studies will give a clear understanding regarding the risk of potential research, such as biological productivity and fishery. biological study will indicate the quality of water and tolerance limits as apllicable to various organism. Thus considering the nature and behaviour of the waste from physical, chemical and biological points of view, it is possible to select a site for suitable disposal.

According to official specification, waste discharge of solid and untreated effluents in the coastal water, are prohibited except under certain conditions. Only treated liquid wastes keeping the prescribed limits can be released into the coastal marine environment. But existing pollution control law is not properly followed. Effective law and its immediate implimentation is very much needed to combct coastal pollution problem.

According to S.Z. Qasim & Sengupta (1980): At present India is having quite inadequate facilities to handle the large volume of waste. Practically no facilities are available in almost all cases for the safe disposal. Very often a major portion of waste water is being conveniently discharged into near by fields, streams, backwater or the sea without proper treatment. This has posed serious concern to

97

-----

the Government.

Accordingly many steps have been initiated to improve and preserve the quality of water. It has been suggested that the cities producing large volume of waste water both industrial and domestic nature should be completely severed and wastes should be treated and disposed suitably. In this pioneer studies in India being conducted in and context Bombay. The best measure to conbat pollution 15 around of effluents and recycling of waste meterials. In control scientific term such process is called rupology. Anima] feeds, fertilizer composts etc can be produced from the processing of many agricultural and industrial wastes. Many organomatellies and organics can be disrrupted by bacter [3] filters to give useful byeproducts. Waste can be burnt as fuel and sewage can be converted to methane (CH ) fuel. Вy

action of suitable algae and becillietc sweage can be processed to give animal feeds, enzymes, sulfer and other chemicals. Marchent vassels may be legaly required to strilise the waste water by chlorine before releasing it into the sea. Effluents which are released into the sea should be away from fish farms. It is essential to monitor all city sewage and industrial effluents of nuclear assimilation capacity from the desired water quality criterion. Thus to problems, develop suitable solution to pollution investigations are to be undertaken. It is necessary to study the diffusion and disperssion characteistics of coastal water in which waste disposal is supposed to planned.

yo

Linving <u>Resources</u>: The national demand for coastal living resources and their products has to be developed with proper There perspective. i s a need to organise fish product development along with an effort to expand the internal as well as the external market. The catch can be e xpande d by with the halp of efficient managerial skills and availability 0 f required infrastructure. The population structure and dynamic of fisheries have to be estimated from detailed knolwedge of life history, reproduction, migration and growth potential. There i s urgent need for proper training, strengthening of national and regional research technology & institutions to develop coastal fishing. Development agency required in coastal fishing villages for enthusing i s the people toward efficient methods of fishing , aquaculture and diversification. Political support is nessery for legal protection to marine fishing, aquaculture and ecosystem preservation in coastal zone.

Considerable knowledge exists in the country and an been set up for efficient extension service has the development of aquaculture and coastal mariculture. In many models cooperatives, through organisational improvements, the middle man has been eliminated. A Krishi Vigayan Kendra for mariculture (From service center) was established at Narakkal by the centeral Marine Fisheries Research Institute. The transfer of mariculture technology to farmers by the method of learning is the main objective of the center. At Kovalam taken bending of sea-farming with capture fisheries has a

place under the auspices of the coastal Marine Fisheries Reasrch Institute. A B<sup>1</sup> ean of Fish Genetic Resources has been set up in India for pres evation of genetic materials for aquaculture and mariculture. In the light of India experience following suggestion can be advanced.

- Suitable areas should be mapped out for cultivation of particular species.
- Assessment and monitaring are necessary for regulatit and conservation.
- Overfishing has to be guarded and environmental protect: should be assured.
- Effective beach landing facilities are required along with infrastructure.
- Effective systems should be established in all coastal states for distribution and marketing of fish catches.
- Coastal aquaculture should be recognised or an industry so as to stimmulate rapid growth.
- Polyculture as opposite to monoculture, can be attemped for compitable living animals.
- 8. Mariculture and brackish water aquaculture can be adopted in mangroves, swamps, salt pans, steam and open sea and can be integrated with agriculture and animal husbandary.
- 9. There should also be close cooperation between marine management bodies and authorities responsible for neighbouring areas because fresh water and coastal habitate are very closely related.

Non Living Resources: Among the coastal zone common salt has important position. It is extracted by evaporation all along In India chemical extraction the coast. of iodine and magnesium is carried out in Mahatastra and Gujarat coast. Now lodi ne and magnesium can also be extracted by electro chemical means. The Salt Research Institute at Bhavnagar has carried out many successful extraction projects. Certa in area in India like the drier parts of the Gujarat coast or some of the crowded coastal cities, might need abundance of fresh water, which can be had from sea water by cheper methods of desalination. The Salt Research Institute at Bhavnagar has developed desalination plants of various sizes.

Ιn India losts of terrigenous , biogenous and chemogenous deposits are being found in the coastal zone. But still its new and appropriate method of solution minity is There are often deposits of sulfer, iron & a awaited. phosphate which can be mined from the bottom of coastal When the deposits are very near to shore water. then minling can be done by tunnels from the land as in the case of iron mining in Japan. In India, there are known mineral deposits of sulpher, iron and phosphorits but the mining has not yet begun. Shallow sea nodules are not economically very important in Indian coast.

In Indian coastal zone possiblities of power generation, utilizing solinity or thermal gradients across the thermocline is being studied. But such study is still in theory . No such power generation has yet been put into practice commetcially. Since there are many other cheaper methods, including the use of tidal energy. So commercial uses of such energy will be very fruitful to India. Tidel energy can be developed on the line of hydroelectric project. Tidal power plan can be utilized for with recreational facilities and aquaculture. A project is under investigation in this connection at the Central Water and Power Research Station, Pune. Considerable research and development efforts are required in this frontier like data collection, analysis, environmental modeling, selection materials site etc.

India has mounted a major effort to increase its oil exploration and development capabilities. Over the coming years this effort is likely to increase rapidly. Iresent activities related to offshore production of oil and gas are mainly confined to Bombay high area. But the exploration activities are intensively going on both on the east and west coast of India. A large number of supply vessels and other multi-purpose support and production vessels, helicopter. Crew boat well edmiped harbour etc are required. Along with various development programmes, utmost care and preventive measures are necessary at the national level to combet polution due to oil.

<u>Ports and Harbours</u>: With the growing population use of coastal resources is increasing rapidly. It needs to increase the volume of seaborn traffic in petrolium and petrolium products, mineral & ores, coal, fertilizers, food

material, fishing etc. This has necessiated the development of new harbours, the expansion of existing harbour and port facilities in coastal area. Coastal shipping has become very important economically. It is therefore, necessary for India to the unit cost of transportation reduce by introducing large ships and cargo containerization. In Indian coastal zone many harbours need a regular dredging to maintain required depths for example on Tamilnadu coast. Congestion is becoming a serious problem particularly at large ports of India. It has, therefore, become necessary to divert ships to uncongated ports and develop others to recive the incresed traffic.

Recreation: Coastal zone has a great potential of recreation facilities which attract tourist from near and for. Ιt enlarge employment oppertunities and getting more economic benefit. Sport fishing provides recreation and adds to food supply. Hotels and resturents can provide better facilities for sport fishing, aqualungdiving, swimming, sunbathing on and enjoyment of fresh sea food. Aquarium, beaches occanariums and coastal scenery, boating and yaching can greatly add to economic and social gains. India is planning to develop sport fishing in the Andman and nicobare. Tourist facilities are being developed through out the coast. Some important places of more attraction are Goa coast, Kovalom in Kerala and Caromandal, coast. A national park has been set up at Kargudi islands. Many places of pligrimage in Inda are located on the coast which need better management.

Thus the principle goal of coastal zone management should be to recover or preserve resources of value in the coastal area. But it should be without increasing the burden of natural and mon-made stress to a point where either the physical environment or its users suffer serious lose. At present mainly following research programme are proposed.

- Bathymetric Surveys: Meanurment of currents, waves and tides.
- 2. Study of erosion and accretion problem.
- 3. Harbour protection and development
- 4. Environmental monitoring along with coast and esturies.
- 5. Coastal Reserch Vessels are proposed to be acquired.

#### <u>Reference</u>

- 1. Milner. B, S, <u>Conservation of Biological Resource of the</u> <u>coastal zone</u> (California, 1969) P. 42.
- Qasim, S.Z. and Sengupta, R. "Present status of marine pollution in India" <u>Management of the Environment</u>, (New Delhi, 1980) p. 310-329
- 3. CUPS, 1980, Status of water supply and waste water collection treatment and disposal in class II towns of India, <u>Control of Urban Pollution Series</u>, no 6, 1979-80
- 4. <u>Illustrated</u> <u>Weekly of India</u>, December 8, 1974 p.19,20,/Jan. 10 1977, p.41
- 5. Financial Express, November 8, 1976
- 6. Competetion Master, Vol. XVIII, No 8, January 1977.
- 7. The Times of India, June 17, 1978
- B. Aaron L. Denzing, <u>Marine Pollution, A frame work for</u> <u>International control</u>, (Washington, 1972)
- Studies on Co-operation for Development in South Asia, <u>Indian Council of World Affairs</u>, (New Delhi, 1983)
- 10. Dwivedi, S.N. & Desai, B.N. "Oil pollution along Gujrat coast and its possible sources" <u>Mabasagar</u> Vol 7, 1974, No 1&2
- 11. Amstrong J.M. and C.L. Kureth, "Some observations on the Longrad Tube as a coastal protection structure". <u>America</u> <u>Society of Civil Engineers Coastal Structure</u>, (New York, 1979), Vol I P. 250-259.
- 12. Annes C.A, <u>Madras Distric Gazathers</u>.

- 13. Ahmad E, Soil Erosion of India.
- Paicoe, E.H.A <u>Manual of Gealogy of India and Burma</u>,
   (Delhi, 1964). P 1898.
- 15. Technologies for coastal erosion control, Department of International Economic and Social Affaire, <u>Oven Economic</u> and <u>Technology Branch</u>, <u>United Nation</u>, (New York , 1982).
- Spencer, W.H., <u>Environmental Management for Paget Sound</u>,
   (Washington, 1941) P. 4.
- Indian Standared criteria for controlling pollution of marine coastal area. No.-19, P 1967-76.

CHAPTER VI

•

GUJARAT COASTAL ZONE: CHARACTERISTICS & PROBLEMS

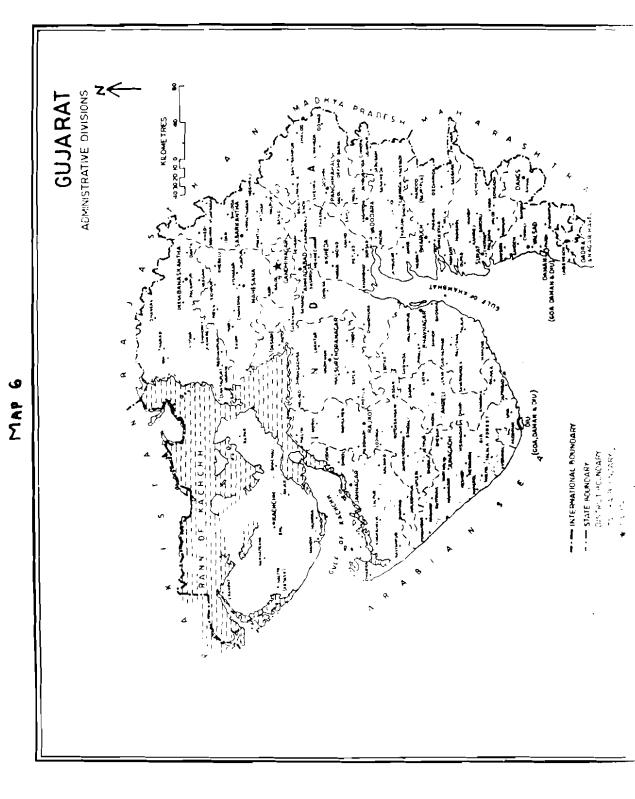
•

#### CHAPTER VI

### GUJARAT COASTAL ZONE: Characteristics & Problems

coastal zone has unique geographical Gujarat extent. · It includes twelve coastal districts. Gujarat has а very long coast line measuring about 1600 kms. In the cambay region coatal zone is about 50-60 km wide from the shoreline. [t i s variable in Kathiwar. On the south east rocky and cliffed area the inner margin of the coastal zone varies from 5 to 40 km from shoreline. In S.W. Kathiwar from near Diu to Dwarka it is about 20-30 km inland. The position is similar the coasts bording the Gulf of Kutch. round In the cambay' region the inner limit of the coastal region lies in a plain is highly wavy entering deep inland into the faulted and basins of the Tapti and Narmada and remaining nearer shore on the western edge of the Saturna horst. Towards the north o f this Gulf the limit lies over a much gentler plain surface. In Kathiwar it is irregular in the south east because of the nearness of the basaltic hill mass but it is rather even in the south and south west probably due to faulting. The eroded slopes of the basaltic interier make the inner limit of the coastal zone irregular in the north of Kathiwar and in Kutch.

<u>General Topography</u>: The coastal topography in the cambay region is marked by low plain topography north of Bulsar. As a result of such topography the shoreward margin



of the coastal zone adjoines the marshes which are frequently k na in width. Within the marshes there are interfluvial 8 patches of higher cultivated ground carring settleme-There are rocky residuals 15 to 30 m. high within thee patches of cutivation and settlement at some places. Further inland the coastal zone is marked by one of the worst type of gully erosion in India. Between Bhaunagar and Diu the zone is marked by an irregular surface dotted coastal たい hills and swampy lowlands. Cliffs mostly 15 to 30 m big occur at the waterline. Further west the coastal zone is more or less uniformly low plain. Shoreward the coast v margin between Div and Dwarka adjoins narrow beach ridges. Landward of these sand hills a few rocky hill appear on the plain tract and the surface rises impreceptibly to the margine of the main hill mass at a distance of about 15 km from the shoreline. On the north, in the Rann of Kutch one of しわり most prominent features of the coastal zone is formed by the long line of dead but high cliffs ranging from 80 to 70 m high.

Structure & Relief: North of Bulsar we have coastal alluvium over most of the combay coastal zone. Nummulitic to Gai series which is of Eocene- Miocene age, exit conceled benetithe alluvium of either side of the Gulf. This has been proved by the discovery of petroliferous beds. On the Kathiawar side Perim island bears witness to this fact by being composed of couglomerate (Miocene-pliocene) reach immammrian fossils. Tertiacies older than these conglomerate:

and capped with laterite are found between Broach and Surat and consist of clays, sandstone, limestone and gravel. The limestones occupy the lower position in the series. These Tertiaries occur unconformably in traps.

Gujarat coastal region in one of the few regions . C. ( coastal India where the geological history is presented to great extent in the rocks of the region in Kathiwar Peninsula Deccan Lava forms the inner parts of the coastal zone . the north it touches the shoreline where the coasta' and shore zone are farmed of low plain and marshes as well a cliffs. Elsewhere the coastal region is partly coastal alluvium and partly of Tertiaries. It is believed that  $\mathbf{r}\mathbf{h}$ Kathiwar peninsula stood 150 feet lower then at present and was probably in Plistocene time an island or group of islands. Near Dwarka there are clays and foraminiferour limestone known as Dwarka beds. These beds are of Oligocenepliocene age. They form the coastal tracts and probably a belt of similar rocks occurs in the southern part of kathiwar pensiula. In Kutch the coastal region is formed by a belt of alluvium, It consists of wind blown loam and sand underlaim by clay 5 to 16 km wide. Soild rocks appear only at one point on the shoreline. Between the alluvial belt and the trap there are two belts of tertiaries -roughtly parallel -t $\circ$ shore. The older band consists of clays and limeston the and is of Eocene age. The younger beds are sandstone and clays ranging in age from lower Miodene to Pliocene.

The esturies occuring in low-land areas particularly the

cambay region are characterised by mud flats and marshes. While ria shore is prominent on the west coat between Ratnagiri and Bombay. Esturies dominate on the south of Kathiwar coast, near Dwarka and Port Okha and Gulf of Cambay. The esturies become notably broad north of Bulsar in the cambay region. All the rivers e.g. the Tapti, the Narmada. Dhader, the Ulhas, the Mahe, the Sabarmati, the Kin the the Purna and the Ambika etc are marked by estuarine mouths. flats and salt marshes and in some extensive mud cases by esturine islands. Such mud flats also occur in the low-land stretch e.g. in Elephanta island and Mahim Bay . In some parts the marshes account for about one-forth of the width of the coastal plain. The swamps and mud flats are 6 to 8 km wide. Apaart from these area marshes occur on a large scale in the seasonally inundated Rann of Kutch.

Erosional and Depositional Aspect: There are mainly 3 types coastal erosion in India ie. cliffing, sheet and Gully of erosion. The topography can be grouped under two heads lie erosional and depositional features. Viewing with example from Gujarat coast we have a very interesting picture. Gully erosion and the formation of bad lands is developed to a high degree in the coastal zone round the Gulf of cambay in the Tapti, Narmada, Sabermati Mahe and valleys o f the particularly north of the Narmada. Eastern and northern part of the Gulf of cambay is one of the most spectacular regions India as respects land and gully erosion. This type of of excessive land erosion contribute to the shore zone

a large amount of sediments which might be partly responsible for the notable growth of mud flats and marshes in the combay region. Sheet erosion however is quite marked in all the above noted area of gully erosion.

depositional features dunes, alluvium and latrites Ιn important. The western coast of India from Cape Camorite are to the Gulf of country in largely dune-free. Some dunes occur in the coastal area of Surat and Bharoach also. Anothe zone of dunes occurs between Veraval and Dwarka on the southwestern Kathiwar coast. Some sand dunes also occur in the coastal areas of the Kutch. S.W. of Kathiwar coast the dunes are oriented roughly transverses to the prevailing onshore At Sannand in Gujarat the alluvium was found to bo winds. thicker than 90 metres.

The <u>Situation: (Emergence and </u> Submergence) <u>Isostatic</u> aspect is prominent in Gujarat shsoreline submergence particularly round the Gulf of cambay north of Bulsar up to Bhawnagar and southern part of Gulf of Katch. Here near shoreline is very indented with deep esturine inlets or the flats and marshes are very common in the shore Nud sea. esturies and marshes have been formed due tin zone. Here of marine action. The showeline of t he Gult σť dominance Kutch, particularly its southern shore is very indented dispite the low level plane surface of the coastal interior. This indicates the submergece aspect. Except this deep 1: of: occupied by the port of Kandla) a number of off-shore (one island, and several esturine river mouths are the proves in

the favour of the submergence aspects.

1n the <u>south</u> east and <u>south</u> west part of the Kathlawar both emergence and sumbergence are important. That is why this port is known as compound shore line. Here the cliffs. islands esturies and inlets pointing to submergence while off shore bars and local straightening of shoreline related to the emergence aspect. Between Bhaunagar and Div the shoreline indented from Verval to about i s fairly Dwarka. It is remarkably straight and possess a dominantly emergent aspect. There bars and spits on the mouth of several streams. are marshy belt particularly near There is Porbandar or Navibandhar or Maini near the esturies of streams.

### Continental Shelf on Gujarat Coast

Roughly speaking, continental shelf means the marine floor between the normal shoreline and the submarine contour of 100 fathom. Although some differ from such a definition, the 100 fathom contour has a mimplicity and is suitable for practical purpose.

In comparision to the off the Gulf of cambay, the continental shelf near the shore in the Gulf of cambay is relatively deep. The 5 fathom contour interescts the coast near the mouth of the Narmada and <u>Gogha</u> on the Kathiawar The sheet gradient in the combay region is long i.e. coast. higher significant fact 7°. A in this region is the indifference of the shelf alignment to Kathiawar coast. ΠD spite of the projection of this peninsula towards the sea the shelf margin maintains the same trend that it has been

following from near Trivendram to off Bombay. Consequently the width of the shelf off Kathiawar coast is only about 100 Κm and the gradient for the whole shelf is about 6'. The Gulf of Kutch is a very shallow region like Palk strait bc' Rann of Kutch i s hardly a subsmarine the surface 01 rontimental sheet. It is a sandy desert or dry swamp for of the year and is submerged only during the monsoonmost the marine water is pushed into the Rann by the when strong south west winds. Here shelf deposits are known to be gravel, sands, silts and muds. Among the littoral - **dep**ositr we find silt flash in the Gulf of cambay. Near the snore mud flats are found in the esturies of Narmanda and Tapti river. The geology of the shelf is analogous to that which occurs the shore on the adjoining land. The major part nearest of continental shelf between Ratnagiri and Kathiawar in the Deccan leva. The lava extends right up to the shore in the region from Ratnagiri to Daman and on the other lavo entire covers most of Kathiawar Peninsula. The geological formation the shelf is expected to be oligiocher and Lover Miocena on sedimentary rocks like friable sandy shore and limestones, off Kori Creek and other tracts off Kutch and Kathiawar stated earlier it is believed peninsules. As that the Kathiawar peninsula 150 feet long than at present and **N**a 3 probably in pleistocsne time as island or group of island. a fact lands strong support to our conclusion that + 5.0 Such shelf is formed of the same rocks that occur on the COASIS the continental shelf of the cambay region the 1.3 % -In

appears to be over with later deposite. These consists of Nummulitic limestone inceeded by later conglomerate.

<u>Gujarat Region</u>: The maritime make-up of Gujarat gives it a geographical personality of distinct character. Its morphology, drainage, climate, desert, and Ranns, in harmony with human activities lead to design and to identify region of various orders. The Gujarat region is divided into tw , first order; Five, Second order; and Tweleve, third order region:

A. Gujarat Region West ;

a.	Bhuj	Region	The Rann of	Katch	
			Kutch peni	nsulà	

b. Kathiawar Region Kathiawar North Kathiawar Core Region Kathiawar Southern Coastal Region

B. Gujarat Region East;

c. Ahmedabad Region East
 Ahmedabad Region West
 d. Khambat Region
 Khambhat Region North
 Khambhat Region South

e. Eastern Hilly Region The panchmahals The Narmada-Tapti Region The Dange Region.

In present study we are concerned with only Guj at Region West. It consisits of coastal segment with density ranging betwen 50-100 person per sq. kmt. Over 80% of its inhabitants are rural. Kutch has reserves of 172.88 million tonnes of lignite, monthly in western part particularly Lakhpat and Mandvi taluka. Limestone (Res ever: 7765 fillion tonnes) occurs at Lakhpat taluka. Salt occurs at Padana, Kandla, Mundra and Jokhan.

Kathiawar region includes the districts of Jaminagar, Junagadh, Amreli, Bhavnagar, Rajkot & Surendranagar. The region has an irregular highland core. This hill masses covered with Deccan lavas are surrounded by the oligoc**en**e pliestorene deposits. The peninsular configurati and modifies the climate, especilly along the coast. The annual rainfall is betwen 40-60 cm. Dry decidious vegetation found in Amreli, Junagadh and Bhavnagar. The region is is primarily agriculture with NSA 62.7%. Minral resources are considerable. Limestone quarries are located at Jamnagar and Junagadh. Salt pane are found along the southern coast of the peninsula in Junagadh, Kutch, and Kathiawar. Both ¢٢., them stand apart with their contrating characters. Ιt emerges as Bhuj and Kathiawar Region. The emergence of land with the retreat of sea has resulted into Ronn, a huge stretch of naked tidal mud flats, isolated saline flecks and dead creeks bounded by salt. The highland core is engirdlad with coastal alluvium and milliolites.

The region is hot and dry with very high temperatures in

its desert fringe in the north. Except the southern part (40-60 cm), The region receives less than 40 cm rainfall and the variability is over 60%. The Rann is barren but Kutch contains through scrub. Only 2.09% area is under forest. Bajara take the prime place among the agricultural crops. Other important crops being oilseeds, Jowar, cotton, groundnuts and wheat. This Bhuj region is neary sparsly populated. It exhibities three distanct unit: Practically unpopulated Rann, the central rocky core having a density of less than 50 persons per Sg.Km

Textile constitute the main industry of the region. Cotton textile units are located at Bhavnagar (20), Jetpur (2) and Rajkot (8). Woolen textils centre is at Jamnagar where as silk textiles have developed at Jamnagar, Amreli and Bhavnagar. Cement works have developed at Dwarka, Sikha and Porebander. Kathiawar region is next to Ahmedabad. Baroda Region bas chemical industries.

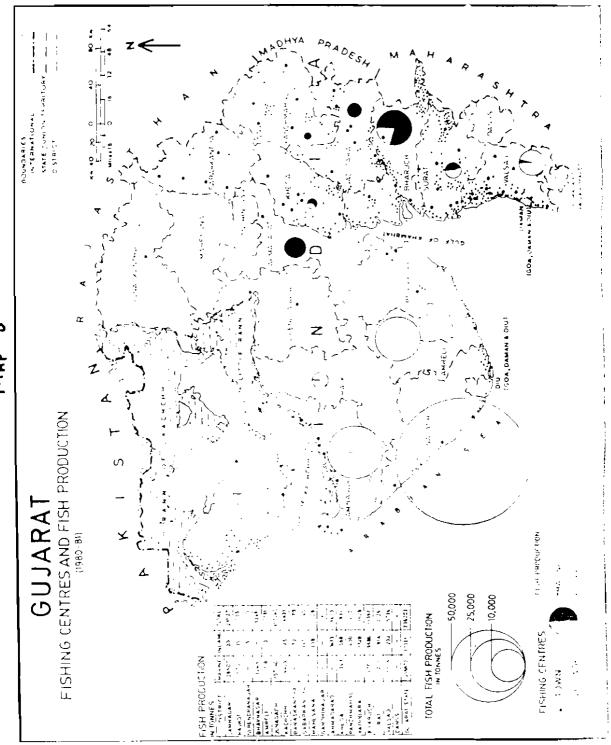
The Kathiawar North is spastely populated with exception of Jamnagar, Rajkot and Surendranagar. On the other hand southern coastal regions is very densely populated in Kathiawar. The core region is on the whole moderately populated except Junagarh taulka which is comparable '' Jamnagar in density.

### Fishries:

Gujarat is well placed for development of arine fishries in the country. The state ranks forth in marine

fish production with approximately 15 percent of the toth marine fish production of the country. Gujarat has long coastline nearly one third of the country, broken by severbays, inlets, road steads, esturies and marshy lands. The area available for fishing extends from Lakhpat in Katch district in north to Umbergaon in valsad district in south of the state. Important commercial varieties of fish namely Pomfrets, Jewfish, Bombay Duck, Pranws, Lobstars, [ ]iah salmon, Mullete etc. are found in large quanties in these areas. Gujarat is having nearly one lakh square kilometer of the continental shelf with 11 intermediate, 28 minor and 186 marine fish landing centre.

According to the final figures of the 13th livestory 1982, there are 590 fishing villages in census the state classified as 179 marine, 369 inland and 48 estuarine villages inhabited by fisherman population of 2.25 lakh. Out of this population, 0.8 lakh persons are active fishermen who are engaged in fishing, marketing of fish, repairing of boats/nets etc. As on 31st March, 1987 there were 13811 fishing boats registered in the state. Out of those 5311 boats were machanised boats. Besides marine fisheries and various resources, the state has considerable potential for coastal aquaculture and mariculture in over 3 Lakh hactare; of the coastal base interspread with a large number of creeks and low lying mud-flats. Tot 1 active fisherman are further spelt out in various branches of fisheries as given in following table:



MAP 8

Particulars Engaged in	Live Stock Census Year 1982
1. Marine fisheries	55,787
11. Fresh Water fisheries.	15,388
111. Esturine fisheries	7029
	Total 80,204

\_\_\_\_\_

<u>Review of the progress</u>: The fishery developmenmt programmes in the state were initiated in a very modest way by the former Princely State of Jamnagar (1933), Vadodra (1942), Kutch (1943) and Junagarh (1946). After independence, the initial development activities of the Saurashtra region were carried out by the then Department of Marine Products. After the formation of the separate state of Gujarat in 1960 fisheries development recieved more attention of the State Government.

The full extent of marine and brackish water resources so richely available in Gujarat have not been fully assessed so far. They are far from being fully exploited or developed. Table below reveals that the fishing in the sea is generally confined to the coastal belt upto 25 fathoms and in certain areas up to 40 fathoms.

Depth Range		Area 2		Standing Stock
(In Fathom)		(In Km <sup>°</sup> )	(In	Tonnes)
0 to 25		44,723		1,79,499
25 to 40		11,277		44,005
	Total	56000		2,23,504

(Source: Development programme 1987-88 , Gujarat State Budget Publication No-31). Gujarat has come quite close to reasonable utilization of the potential of demensal marine fisheries upto the depth of 40 F. The state has a large continental shelf of 165 lakhs sq. kms. of fishable potential. The coastal belt of Gujarat provides a large number of tidal creecks and low lying potential resources of about 3.68 Lakh hectares for tapping and lauching mariculture, brackish water and aquaculture programmes all along the coastline.

The marine fish yield which was 0.79 lakh tonnes in 1960 has increased to 2.19 lakh tonnes in 1980-81 and 3.07 lakh tonnes in 1985-86 (Table I). The contribution of the production from marine resources of the state in the total fish production is of the order of 3.16 lakh tonnes, constituting about 93 percent of the total fish production of the state.

The marine water of Saurashtra peninsula offer the richest fishing ground on the west coast of India. Most important commercial varieties of fish include Pomprets, Bombay duck, Dhowa, Indian Saleman, Hilsa , Goldera and Mullet, Lobster, Seer, Fish Perch, Prowm, Silver bar, Ee etc. Besides optimum condition prevail in the Gulf of Y tch for growth and sustenance of pearl oysters, edible oyster, window pane oysters, chanks and other shell fish, Turtel and See weeds of commercial importance. The contribution of different district in the marine fish production of the state is evident from Table III.

From table II and III one can easily extract a olear

## TABLE I

## MARINE AND INLAND FISH PROOCUTION

(IN MILLION TON	NES)
-----------------	------

Marine	Inland	Total
0.79	-	-
1.57	0.07	1.64
2.06	0.16	2.23
2.18	0.17	2.36
3.07	0.24	3.31
3.13	0.26	3.39
	0.79 1.57 2.06 2.18 3.07	0.79-1.570.072.060.162.180.173.070.24

\* (estimated)

Source: Statical Atlas of Gujarat Vol II.

120

. \*

د

FISH PRODUCTION IN GUJARAT STATE : IN MAIN COASTAL DISTRICTS

	District	Marine Fish	Production	(In percentage
No.		1978-79	1979-80	1980-81
1.	Jamnagar	9.48	11.97	19.02
2.	Rajkot	1.17	0.22	0.79
3.	Bhavnagar	0.18	0.40	0.57
4.	Aareli	14.50	10.41	7.85
5.	Junagadh	69.67	71.06	71.75
6.	Katch	2.74	2.76	2.01
7.	Kheda	0,12	0.12	0.16
8.	Bharuch	0.74	0.56	Q,78
9.	Surat	0.36	0.39	0.55
10.	Valsad	1.04	<b>2.</b>   t	2.52
11.	Gujarat State	100.00	100.00	100.00

Source: Statistical Atlas of Gujarat Vol II



## TABLE III

# FISH PRODUCTION IN THE COASTAL DISTRICTS OF GUJARAT STATE

Sr. No.	District	Marine Fish	Production (in	tonnes)
		1978-79	, 1 <b>979-80</b>	1980-81
1.	Jamnagar	21797	24755	28507
2.	Rajkot	26180	455	1731
З.	Bhavnagar	424	822	1249
4.	Aareli	33349	21529	17178
5.	Junagadh	160223	146921	157040
6.	Katch	6298	5706	4405
7.	Kheda	280	251	343
8.	Bharuch	1694	1158	1701
9.	Surat	844	<b>79</b> 7	1212
10.	Valsad	2382	4355	<b>550</b> 6
11.	Gujarat State	229971	2067 <b>49</b>	<b>2188</b> 72

picture of marine fishing in the coastal district of Gujarat. such districts have been mention which Here have main contribution in marine fishing. Table I shows that Junagarh ranks first (71.75%) in the state. It keeps 20.6% of the total fishing population of state (Table V). Junagarh has C' marine villages and 3 towns. (Table IV) Although Kutch 56 marine villages and 3 towns but having only 4.00possess fishing population, and accounts for only percent οf 2.01 percent of marine fish production of the state. District like Kheda, Bharuch, Surat, Rajkot and Bhavnagar produce less one percent of the total marine fishing production of then II). On the other hand Jamnagar and Amreli state (Table significant position i.e. 13.02 and 7.85 possess percent respectively in marine fishing of Gujarat. According to Table V . Junagarh and Valsad possess nearly 20 percent and percent of fishing population of state but as regard to 30 number of marine fishing village Kutch ranks first (55). Jamnagar ranks first in number of marine fishing towns (8). variation of length of coast, levels of economic Due to development there is great variation inproduction of marine From Table IV it can be said that in fishing marine fish. Valsad, Bharuch , Surat and Jamnagar districts have Kutch. significant position.

Various programmes for development of marine fisheries include mechanisation of fishing crafts, establishment of sevice station, providing incentive and f ancial assistance for improvement of traditional methods of fishing, supply of

#### TABLE IV

### DISTRUCTWISE COVERAGE OF TALUKAS, FISHING VILLAGE AND TOWNS IN GUJARAT COAST 1982 CENSUS

Sr. No.	Name of District	No of Talukas covered		No. of Village			No. of Towns		
		Covered	Marine	Fresh Water	Estu- rine	Marine	<b>Fresh</b> Water		
1.	Jamnagar	4	12			8		_	
2.	Rajkot	1	6	-	-	-	-	-	
3.	Bhavnagar	5	3	5	-	2	1	-	
4.	Amreli	3	6	-	-	1	-		
5.	Junagadh	6	21	-	-	3	-	-	
6.	Katch	7	56	-	-	3	-		
7.	Kheda	9	-	30	7	1	5	-	
8.	Bharuch	9	15	51	17	-	3	2	
9.	Surat	12	13	118	5	-	5	2	
10.	Valsad	8	26	39	1	3	, 7	2	
11.	Ahmedabad	1	-	-	-	-	1	-	
12.	Vadodara	11	-	37	8	-	7	-	
	Gujarat S	tate 100	158	320	41		21 4	<b>3</b> ' 7	

Source: Bureau of Economics and Statistics Govt of Gujarat.

125

modern equipments and exploration of deep sea fishing ' grounds. The Gujarat Fisheries Aquetic Science Research Station at Okha has undertaken various research projects to contribute to the increase of fish production, rear pearl oysters, window pane oysters, sea weed culture and to de slop exporatable and commercial varieties from various marine fish products. The co-operative movement is being recognised and an apex state level organisation, namely, Gujarat Fisheries Control Co-operative Association has been set up in 1956. Its function is to deal with different activities like fish processing, strange, freezing, trade and export of fish and its by products. The various schemes for the development of fisheries in Gujarat aim towards increasing production of fish, its by products and establishment of fish-based ancillary industry and thereby uplift the society and economically backward community of fisherman and tribals by providing them employment. Many training centres have been set up for imparting training in marine fisheries at Veraval, Porbander and Valsad. Marine fisheries research station at Okha has been stablished. After examining the potentialities of fishing ports in various maritime states all over India looking to the vast potential resources of waters and of Saurashtra Peninsula, an Integrated Marine Fisheries Project Veraval and Mangral has approved by the world bank at in 1977. This world bank assisted work prograssed instantially during the year 1986-87. The Fisheries Terminal Division at Mangral and Verval have come into existance on 23 April 1985

#### TABLE V

### DISTRICTWISE FISHING POPULATION AND WORKERS IN MAIN COASTAL DISTRICT OF GUJARAT. 1982 CENSUS.

Sr. No.	District :	No of Towns and villages covered			Persons engaged in fishing and related occupation		
		:		Percentage; to total ;			
1.	Jamnagar	20	11106	4,93	4527	5.64	
2.	Rajkot	6	2456	1.09	1326	1.65	
з.	Bhavnagar	11	2304	1.02	861	1.07	
4.	Aarell	7	17457	7.74	6190	<b>7</b> ,7?	
5.	Junagadh	24	46456	20.61	14002	17.46	
6.	Katch	60	5160	4.06	3782	4.72	
7.	Kheda	43	4223	1.87	1026	1.28	
8.	Bharuch	88	20255	8.99	7850	9.79	
9.	Surat	143	29336	13.01	11531	14.38	
10.	Valsad	78	66388	29.46	24004	<b>29.9</b> 3	
11.	Annedabad	1	722	0.32	350	0.44	
12.	Vadodara	52	6226	2,79	1770	2.21	
G	ujarat State	590	225440	100.00	80204	100.00	

Source: Bureau of Economics and Statitics, Government of Gujarat.

and 13th September 1986 respectively.

An outlay of Rs 550 lakhs is provided for 1987-88 budget in Gujrat state. During the Sixth five year plan period state conducted the survey of the Gujrat coastal has belt and located 132 sites of possible location for launching coastal aquaculture programms. Out of these sites Mundra (Kutch), Sarthanpur (Bhawnagar) and Dandi Madhwad (south Gujrat) have been selected. The programme for applied studies had envisaged a small percentage of the Sixth plan allocation up to 3%. The important studies taken up were work on pearlculture, oyester culture, prawn hatching etc. According to governmental plan, on marine fishries side studies will be under taken on gear, fuel economy, fish preservation , fish transport, resource development , biological Bombay duck fishery, pollution pre-pollution survey to preserve rich effects fishing grounds. An outlay of Rs 8 lakhs is provided for 1987-88 for programme. An outlay of Rs 23.2 lakh is provided for this 1987-88 for training programme.

fishermen have 12811 vessels Guirat /boats which includes 4858 machanised fishing veloels/ boats for which landing and berthing facilities are pre-requisites being developed is fishing harbour under Porbandar as centrally sponsored programme (50: 50%). Ten projects to provide landing and berthing facilities at Vansibarsi and (Kutch district) Jafrabd, Pajpura, Madhwad Mul-Kosamba dmarka, Amerli and Salaya-Sachena (Jamnagar district) are 🔅 progress as sanctioned by Government of India during Sixth

L

plan. An outlay at 69.50 Lakhs is provided in 1987-88 for this programme.

#### Ports and Harbours

Ports play a very important part in the development o f trade, commerce and industries and act as a catalyst for the development of coastal area and the hinterland. The Sevi around Gujarat has got very favourable features for location of good ports. The various activities all along the coast line of Gujarat at different ports sustain large population employed in boat-building, handling of cargo, fishing trade & commerce. With a large coastline extending from Koteshwar in the north to Umbergaon in the south, Gujarat holds prominant position in the development of maritime trade and economy in the country.

Guiarat is a principal maritime state in the country served by one major port Kandla, 11 intermediate ports and 28 minor ports. Each of the intermediate ports viz. Mandvi, Navlakisi, Sikha, Okha, Porbandar, Veraval, Jafrabad, Bharoach and Magdalla handle a traffic of Bhavnagar, more lakh tonnes in a year (Table VI). The F. than one intermediate ports at Bhavnagar, Jafrabad, Porbandar, Okha, Sikka and Magdalla have direct berthing facilities and these ports are all weather ports. Except at Jafrabad and Magdalla which are used by a small coastal ships, large ocean going can berth at other direct berthing ports. ships The remaining 5 Intermediate ports are lighterage ports where facilities exist for handling cargo by lighters. The 28

TRAFFIC HANDED AT PORTS IN GUJARAT STATE

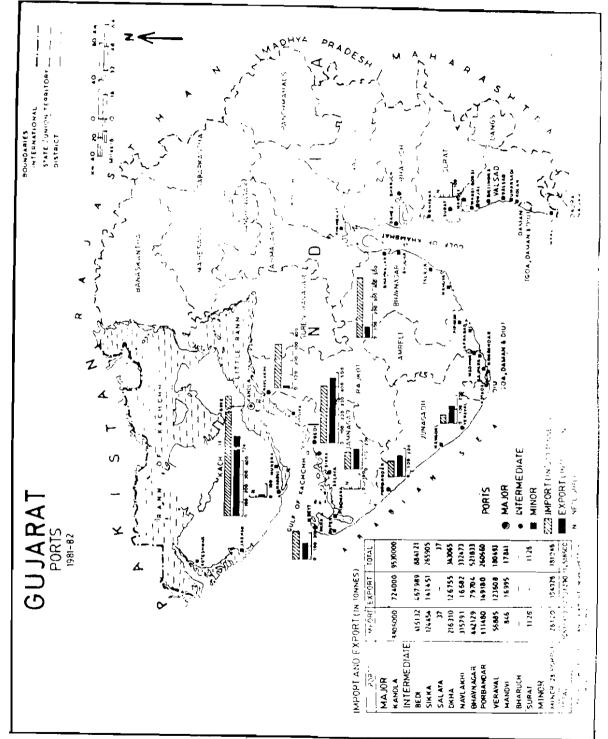
Sr.	Catagory of Port	ts		(In Lakh M.	Tonnes)	
		1960-61	1970-71	1980-81	1981-82	
1.	Kandla Ports	15.9	16.1	88.2	95.3	
2.	Intermediate Ports	20.9	23.6	26.0	28.1	
з.	Minor Ports	3.3	3.1	1.8	1.8	
	Total	39.7	42.8	116.0	125.2	

### TABLE VI B

### TRAFFIC HANDED AT PORTS IN GUJARAT STATE

Sr.	Catagory of Port	ts		(In Percent	centage)	
		1960-61	1970-71	1980-81	1981 <b>-8</b> 2	
1.	Kandla Ports	40	37 <b>.6</b>	76.0	76.1	
2.	Intermediate Ports	51.7	55.1	22.4	22.5	
з.	Minor Ports	8.3	7.3	1.6	1.4	
	Total	100.00	100.00	100.00	100.00	

Source: Hand Book Of Basic Transport Statistics.



**7 AP** 9

Minor Ports are Fair Weather Lighterage Ports or sailing vessels ports or ports having fishing activities. An autonomous Board namely, the Gujarat Maritime Board has come into existance on the 5th April 1982, on, National Maritime The setting up of the Maritime Board is a big leap , Day. forward in the development of the long coastline and numerous ports in the State. The development, conservation and management of all the min c and intermediate ports of the state is done by the Gujarat Maritime Board. Beside sciving the financial constraints experienced in developing the ports, the Board will also help in providing the basic infrastructure facilities at the ports for the benefits of the shiping industry and effectively tap the marine resources of the state.

The major port (Kandla) is administrated by a port trust functioning adminitratively under the Ministry of Shipping and Transport Government of India. Gujarat ports handle a traffic of our 5 million tonnes in a year, consisting of sizeable exports to toreign countries, which earn foreign exchange of about Rs. 12,000 Lakh per year for the country. About 98% of the total traffic is handled at the 11 intermediate ports and 3 Minor ports i.e. Pipavav, Salaya and Mundra. The information on traffic handeld at major port of Kandla and intermediate and minor ports is given in the Table VI. It is evident from this table that the traffic at all ports has increased from 39.7 lakh tonnes in the year of 1960-61 to 125.2 lakh tonnes in 1981-82. It can also be seen

that the percentage share in total traffic at Kandla har considerably increased over the year. The phenomenal increase in the share of intermediate and minor port in the total traffic handled by all ports has accordingly gone down 603 in 1960-61 to 24 % in 1981-82. When from Ve look intensively then picture is some what different. Table VII shows that the total traffic handled by the intermediate and minor ports in 1981-82, the hare of intermediate ports was 54 percent and that of minor ports was only 6 percent. Among 11 intermediate ports. Bedi port alone accounts for as large 30 percent of the total traffic handled by the ports ĕ∮. as Kandla. The other ports handling other than Gujarat significant quantom of traffic are Bhavnagar port with 17 11 percent and Navlakhi and Okha ports each with about percent of the total traffic (Table VII).

that the coastal traffic handled at the It is. seen Gujarat ports has gradually declined in terms or volumes a.5 well as its share in total traffic (1 ble VII). The share of traffic which was 57.5 percent of the total traff coastal year 1960-61 decrease to 22.42 percent in the **ye**ar i n the This is due to decreasing import of fertilizer. 1981-82. fuel oil Clinker salt and LDT of vessels at the ship breaking yards of Alang and Sachana. The main commodities of coasts' import are mineral cil, coal and coke, building materials wood and timber. These six commodities share more than 80 percent of the total coastal imports. On the other hard Salt, Cement, Clinker, line and lime stone, groundnut seeds.

#### TABLE VII

# TRAFFIC HANDLED BY INTERMEDIATE AND MINOR PORTS DURING 1981-82 IN GUJARAT

Sr. No.	Name of Ports	Traffic Handled (in tonnes)	Pecentage as Total
· I.	Intermediate P	orts	
1.	Nandav i	17841	0.60
2.	Navlakhi	332273	11.12
з.	Bedi	884121	29.58
4.	Sikha	26 <b>5905</b>	8.50
5.	Salaya	37	0.00
6.	Okha	343065	11.48
7.	Porbander	260660	6.72
8.	Veraval	180493	6.04
9.	Bhavnagar	521833	17.46
10.	Bharuch	-	-
11.	Surat	1126	0. <b>04</b>
	Total (1 & II)	2807554	53.54
11	Minor Ports	181046	5.06
	Total	2988600	100.00

Sources: Hand Book of Basic Transport Statistics.

chemicals and food-grains are the main commodities of coastal export. Salt contributes nearly half of the total export traffic since the year 1975-76.

When we look into the foreign traffic of Gujarat coastal that it is seen from (Table VIII), that the share zone of foreign traffic to total cargo increased from 43 percent ίD 1960-61 to 78 percent in 1981-82. The main commodities of foreign imports are mineral oil, rock phosphate, food grains, fertilizer and sulpher. While oil cakes, cement, salt and bauxite are the main commodities of foreign export. They contribute nearly 50 percent of the total forign export traffic. Oil cakes alone claims for about 40 percent of the foreign export.

Government of India decided to develop Kandla as the major port of the country. It is the first planned sixth major port of the country after independence. Kandla i S located inside the Kandla creack and protected from south west average tidal range is 5.9 meters which monsoon. The enables ships of deeper droug! to come inside the harbour and unload its merchandise. During 1986-87 161.54 lakh of Cargo was handled by Kandla port constituting tonnes nearly 13 percent of the total cargo handled by all the major ports of India. Among imports of Kandla port, petrolium, oil and lubricants, food grains and fertilizer are important. Sugar, Gurgum, Crushed bones, rocks phosphate and Whereas constitute some of the important commodities bentonite. exported. On 7th March 1965 the Kandla Free trade zone N 2 1

,

### TABLE VIII

#### FOREIGN AND COASTAL TRAFFIC AT GUJARAT PORT (IN LAKH TONNES)

Year	Foreign		Coastal		Total		
	Traffic:Percentage ; ; ; ;		Traffic Percentage		: Traffic:F	Traffic:Percentage	
1960~61	10.13	42,50	13.71	57.50	23.84	100.00	
1965-66	15.21	46.61	17.42	53.39	32.63	100.00	
1970-71	14.54	54.53	12.12	45.47	26.65	100.0	
1973-74	16.80	59.54	11.42	40.46	28.22	100.0	
1974-75	18.50	60.31	12.01	39.69	30.26	<b>100</b> .0	
1975-76	21.36	68.86	9.66	31.14	31.02	100.0	
1976-77	20.11	71.10	8.17	28.90	28.28	100.0	
1977-78	12.21	59.73	8.24	40.27	20.45	100.0	
1978-79	13.16	63.30	7.61	36.64	20.77	100.0	
1979-80	18.85	76.61	5.76	23.39	24.51	<b>100</b> .0	
1980-81	21.93	78.88	5.87	21.12	27.80	<b>10</b> 0 , G	
1981-82	23.18	77.58	6.70	22.42	29.88	100.0	
1985-86					51.29		
1986-87					48 . 37		

.

Source: Directorate of Ports, Gujarat State.

-135

inagurated with the objectives as

- Industrial development and creation of employment oportunities in the backward area of Kutch.
- Utilizing the facilities provided by the major port of Kandla.
- 3. Earning valuable foreign exchange.

<u>Peview of Progress</u>: During the sixth plan port facilit's were provided at Jafrabad and Magdalla ports for heidling captive traffic of clinker. This first stage works of terminal facilities at Dahej and Ghogha for operating Tra-Sea-Ferry service between these two places were completed. The work on the project for providing port facilities at Pipayan, in the backward district of Amreli, was started during the last year of the Sixth Plan. Other important works were understaken at Navlakhi, Bedi an**d** Bhavnagar. Additional Flotilla units and cargo handling equipment Were purchased.

The targets envisaged for the Seventh plan include providing port facilities at Pipavan, Sikka, Koteshwar and Hazira. There are provisions of additional facilities of Navlakhi and at the ship breaking yards all along the Sachap and completion of the work of providing terminal facilites Dahej and Gogha. In addition programmes for augmenting the flotilla units the dredging capicity and the cargo handling equipments etc, will be undertaken and envisaged in the seventh plan. These programme will improve both the rate of cargo handling and the volume of traffic handled at the ports. An outlay of Rs. 575 lakh has been provided for the Annual plan 1987-88 for the development of ports under state sector. The broad break-up of the outlay is shown by following table

Programme

Outlay for 1967-68 Rs. in lakh.

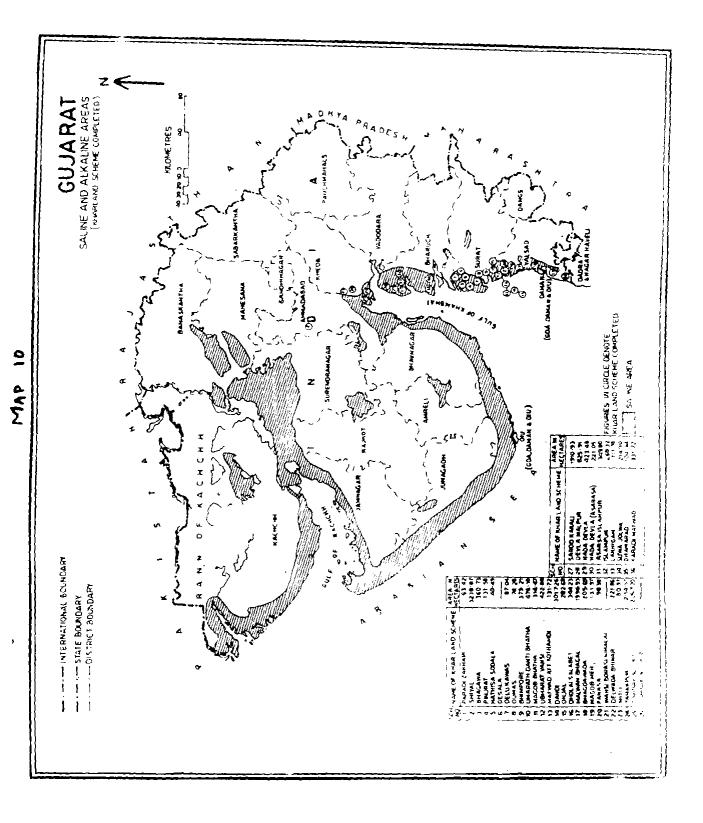
Development of Minor ports	485.0
Construction and Repaire	15.0
Dredging, Surveying and Investigation	, 60.0
Ferry Service	10.0
Total	570.00

In spite of the above development and management programmes progress is slow for want of proper marketing tieups, financial resources, managerial skills and come procedural difficulties. So a package of financial incentives, simplified and streamlined procedures, a efficient one window service etc will improve the better management programmes.

Environment and Pollution on Guiarat Coast: The last few years have witnessed on increasing awareness and concern for environment on Gujarat coast. Some results have been achieved in this concern, particulary in the field of control of industrial pollution through the introduction of sophisticated effluent treatment plants. But still a systematic effort in needed to rectify the damage caused by denudation of coastal floras and founa, unabated coastal erosion, desertification, frequent tidal floods, exodue of people from the coastal cities and pollution of coastal water.

Many environmental problems arise from our attempts to develop for meeting the basic needs of growing population and for improving the standard of living. Development efforts to industrialization, urbanisation, over lead use and depletion of natural resources and consequent destruction of ecosystem in the coastal region. Thus it is the natural necessary to aim at development without destruction.

There is a problems of salinity increase in some parts the state including coastal areas of Saurashtra, Rann o f of Katch and Sunderanagar district. Five desalination plants have been installed and other 17 plants are under various The installation and research and development. stages of serious implication of the " linity problem can be seen from the example of Jamnagar district. Most of the village of of Jamnagar district are adjoining sea coast, as a result the lands of this district have become saline. This which factor has adversely affected the fertility of the land nd. the agricultural production of the coastal zone. To overcome this problem a scheme like reclassification of villages οf Jamagar district was introduced in the year 1983-84. This programme has also been extended on the other affected areas. Upto Scatember 1986, 12965 villages have been covered in the



### TABLE IX

### DISTRICTWISE NUMBER OF PROBLEM VILLAGES IDENTIFIED IN GUJARAT COAST. AS ON 1.4.1980

Sr. District No.	an of wit dis or of	assured source drinking water hin resonable	fro Sal flu tox haz hea	fluorid or other toxic elements hazardous to			
	No .	Population (in thousand)		Population (in thousand	> (	in thousand)	
1. Jamnagar	388	368	20	24	408	392	
2. Rajkot	418	470	66	59	484	529	
3. Bhavnagar	361	291	35	41	396	332	
4. Amreli	310	310	32	49	342	359	
5. Junagadh	516	550	103	151	619	701	
6. Katch	523	247	86	6 i	609	308	
7. Kheda	70	31	374	430	444	461	
8. Bharuch	205	153	5 <b>9</b>	65	274	218	
9. Surat	526	218	81	86	607	304	
10.Valsad	354	187	252	207	605	304	
11.Ahmedabad	389	147	128	128	517	275	
12.Vadodara	502	284	61	123	563	407	
Gujarat State	7053	5129	1985	2059	903	<b>B</b> 7188	

Source: Gujarat State Water Supply Sewarge Board, Gandinagar.

first round, 12709 villages in second round, 4175 villages in the third round and 74 v llages in the fourth round. In addition 6305 villages in Sauratra and 948 villages in Tutch area are also covered. Saurastra Coastal Prevantion of Salinity Ingress Projects have been accepted to assistance by the World Banks. During 1987-88 the total provision made for Research and Development in desalination was 5 Lakh Rs.

Important inorganic resources presently being expolite along the foreshore zone of coastal tracts of Guinrat includes salt and marine chemicals, construction material. etc. Construction materials are found in the form of beach seend and gravel. Extraction of salt from sea water is mainly done with the application of solar energy and the beach sand mining along the lower coastal tract. But these activities also pose environmental hazards in the long run. This has brought into focus by geo-environmental appraisal which has carried out along the Gujarat coast. It has been pointed out that several environmental hazards, both geologic as well 7.5 man-made is going on. It adversely affect the shoreline equilibrium and salt extracting industries and thereby the socio-economic structure of the region. As the sea water is spread and retained in the salt pans the seapage and leakage increases the soil salinity in the coastal area of Gujarat. tends to encrochment over the agricultural land. This In Gujarat coast a severe impact of coastal water pollution has been seen by chemical industring on salt pans. Pollution of esturine regime and creeks because of toxic industria)

effluents may become a serious health bazard in this coast. For example alarming incidents of Cadmium (10 ppm) Chromium (125 ppm) Copper (15 ppm) and mercury (30 ppm) has been detected in water samples from Mumba, Thane and panvel Crecks (GSI report, 1985). It is found that large-scale expansion of salt pans take place along such creacks and such contaminated coastal waters are utilised for salt making. So it is possible these lethal elements may find their- way in the extracted salt. Similar critically dangrous zone along Gujarat coast are Kantiajal - Olpad and Navasri - Auranga tracks.

The direct urban sewage disposal into the intertidal zone is practiced along the major part of the south Gujarat coast. Such activities have polluting effect specially during high tide surges to the marine life as well as salt industry. The problems is particularly acute in Khambhat-Palaj and Umbergann-Sanjan sectors of Gujarat coast.

There are many coastal villages in Gujarat which suffer from excess of salinity, iron of fluorid or other toxic elements hazardous to health. Table IX gives a clear understanding of this major coastal problems. In Gujarat there are 1985 villages which are suffering from this problem. Out of this total 1307 villages are of coastal districts. Problem is very serious mainly in the district of Ahmedabad, Bharuch, Junagardh, Valsad and Katch where total 942 villages are affected. Roughly 14 Lakhs people of the coastal villages of Gujarat are being toxicated directly with this hazard. That is why such problem should be looked into sincerely.

Due to rapid urbanisation and industrialisation of southern Gujarat coastal tract the demand for sand and grave? is increasing day by day. This leads to deplation of thr best and most suitable located reserve on the beaches and barrier bars. The uncontrolled beach sand mining activities along the coast have disturbed the shoreline equilibrium and aspect of beach nourishment. For instance, it was observed that the coastal areas under recent marine erosion such a 5 Kolak, Udwada, Surwada, Deheri, Tithal, Umergaon, Nargal in Valsad district are also the areas that are being mined for sand and gravel. Secondly most of the major coastal streams rivers of Gujarat are being trained and deemed and upstream for multipurpose projects. It causer a drastic decrease of terrestrial sediment influx in the littoral zone of Gujarat. Therefore, such unplanned sand/gravel mining of the beach will cause destruction of natural defence system on the shoreline against wave action. Ultimatel; it endangers the safty of coastal hamlets. Thus in view of above problem i 🗖 could be advisiable to restrict the sand mining activities all along the beaches in Gujarat coast.

Thus salt extraction and beach sand exploitation might be matually exclusive activities on the Gujarat coast, but they create geo-environmental hazards to the entire ecosystem and human habitat. In Gujarat, particularly southern coastal area is very much affected by untreated industrial effluent: and direct urban sewage waste disposal to the inter-tidal Such activities not only affects the marine life zone. but human being, through consumption of contaminated also salt. and water as extracted from such toxic coastal and estuarine regimes. Beach sand mining has a direct impact on shoreling equilibrium and the natural defence system. The magnitude of problem can well be imagined, if the entire the process of degradation and uncontrolled resources deplation is believed be in operation all along the whole Indian coast. Here to there is a need of systematic and guantitative study on these aspects, so that a proper and rational management can be: Any work in this direction will be ultimately helpful, made. to the people and the country.

#### <u>Reference</u>

1. Wadia, D.N, <u>Geology of India</u> (London , 1961) P. 409.

2. Ahmed, E, <u>Soil Erosion in India</u>

- Shepard, Franci' P, <u>Submarine Geology</u>, (New York, 1963), P. 206.
- Joshin, S.C & Bhattarcharya G, <u>Mining and Environment in</u> <u>India</u>, 1988.
- 5. "Study on co-operation for development in South Asia", <u>Indian Council of world affairs</u>, (New Delhi, 1983)
- Roonwal, G.S, <u>Preliminary Review of Development of</u> <u>Resources of Sea</u> (INdia-Country Study) ICWA, (New Delhi, 1981).
- Indian <u>Minerals Year Book</u>, 1985, Indian Bureau of Mines, (Nagpur ,1985.
- Silas, E.G, <u>Exploited Marine Fishing Resources of</u>
   <u>India</u>, (1976)

CHAPTER VII

\$

CONCLUSION

,

## 144

#### CHAPTER VII

#### Conclusion

A spectrum of human needs depends upon many uses and activities in the coastal zone. Some are basic and critical currival of mankind while others are desirable options. † n Go important task of the coastal planner is to identify resurce uses and attendent activities with the urgency and importance of needs. For example worldwide expanding. population has a particular impact on coastal zone development. The increasing coastal population density is directly related to the intensity of the negitive effects оf urbanization. This is a strong signs of growing unstability in the coastal ecology. It is often the basis of constraints on coastal resources accessibility.

The issues and problems are arising from multible use of the coastal zone. These can be resolved most effectently through a balanced master development regional plane. In this connection important consideration in the development planning process may be as follows:

- The economics of profit-oriented competition for access and use of coastal zone resources.
- Sociological and economic factors bearing on issues of environmental degradation and resource conservation.
- 3. Opportunities for technological innevation.

This dissertation addresses a wide range of resource

145

uses, conflicts and problems of coastal zone management. It will be helpful in its approach to the subject to gain on early appreciation of the interdisciplinary perspective. Selected cases of typical goal conflicts, issues and problem has been cited.

Waterfront industrial establishments are heavy producers OF waste products which pollute the Esturies, harbours and nearshore Suitable sites for heavy water. industrie requiring deep water port facilities and back shore accerses are diminishing with respect to increasing national economic need and level of demand. Increasing pollution has damaged the breeding grounds of important marine life species in the coastal region. These include the need for converting specific coastal areas to exclusive commercial or housing development. This will be helpful to regulate the advese impact on biological resources and natural environment in the coastl region. Other required measure are technology o f waste management and pollution control, zoing constraints on critical uses of coastal areas etc.

continued attempts to petrolium resource With development and damaging oil spills exceed tolerance levels for commercial fishing in many location. Indeed it is fact that petrolium products have over-whelming value the to national economy, but commersial fishing also represent CTI essential component of the economy. Therefore these twn should not inadvertently succerb to competition of use of the constal mone. A more balance and rational attempt is needed in this regards with viewing the tolerance limit of population fishery, development of petroliums potential, receation, aesthetic requirements and coastal economy.

We have considered the nature and scope of the coastal zone management. It is necessary to understand the issues, conflicts and environme " within which workable solutions must be developed and implemented. For adequate plann g and management implementation need a national policy guidlines. Furthermore, national authority generally does not have sufficient apreciation and intimate knowledge of regional problem situations to mitigate the local conflicts and environmental resources. For this, development planning f⊂ the coastal zone should be performed with local interests, needs, constraints, and opportunities. These things should he carefully considered within the fix mework of national policy and objectives. The essential management function of planning implementing, and controling operation must be provided for in a unified management system linking national state and local jurisdictions.

The ⊪ost significant aspect of this study is the management and development of Indian merketing zones. A country like India having long coast line and a large population to feed, a tremandous task ahead as а pinneer developing constries. Although it has va 👘 among the resources on the coast, the management is not upto the marl to compete with the advanced countries. Considering the exploitation of mineral and energy resource and management of

the coastal environment, Attention have been given mainly to the development of living resources. The coastal zone ο. India contains the junction of land and sea where the main part of the international trade gravitates. The continantal shelf contain s vast fishries and unexplored minerals. The importent salt industry and coconut cultivation are features of the shore zone. For these and several other reasons coastal geomorphology of India is of more than academic interest.

On the terrigerous deposits, the beaches on the western India have placers of ilmenite, rutile, zircon shelf of magnetite and garnet. However little exploration and exploitation work has been carried out till now. There is no. doubt that the heavy minral places on the beaches and offshore area of India are perhaps for more widspread and richer than on the beaches of the other oceans. The biogenic sediments both calcareous and siliceous are low priced comodities. It is doubtful in the Indian case wheather any of the deposits in the deep sea would be of economic interest future. The increasing demand for construction in near material in India coastal or urban centres have led to the exploitation or comparatively large scale of calcureaus deposits. Island like And-man and laccadive in India whose becoming increasingly dependent on tourism, economics are restraint would have to be exercised for their exploitation. Sytematic exploration of Indian coasts for the phosphorits, the most useful chemical for fertilizer, is very important in near future. The Ocean Economics and Technology Breach of the United Nation Department of International Economic and Social Affairs has Introduced a Marine and Coastal Technology programme. This technolognies for coastal erosion control has been selected as the topic for uch technology review. On the basis of this review in this study anlysis has been made about forces and machanisms responsible

for coastal erosion. The natural and manmade cause of prosion have been identified. A description has been made in detail about the alternative technologies available for, the control of coastral erosion. Among the suggested measures little is working out on Indian coast. So these should be looked into seriously. Although coastal erosion problems is not found throughout Indian coasts, but at some selected patches the problem is very serious for example Gulf of Cambay coast, Orissa and Andhra Pradesh coast etc. At these required places immediate coastal erosion protection , programme is needed. In the same way problem like silting is serious. In this field also proper management also programmes is required. Sectoral activities in connection with agriculture, mining, industry, construction transportation, power generation, trade and commerce, settlement etc may inhence the erosion problem situation. So a unified management and development initiative is required. Thus coastal zome development and management efforts have become necessary to take into account the man-induced cause: of erosion.

India has developed a varied infrastructure for development of coastal resources, along with some areas have to be estengthened. While enguaged in such development India also in a position to enlarge co-operation is with nighbouring countries in a number of directions. There is need for extensive as well as intensive survey. over the continental shelf for mineral oil and gas resources, as ₩e]] as pollution generated by these activities. There is a  $t_{1}$  and for planned development of fishing, especially in the 1**6**55 fished areas of Gujarat, Mahrastra and East coast: Infrastructure and training are limited for longline fishing the major bottlencks for national or regional development are financial, sociological and managerial. Maragerial skills are needed to organise the fisheflock and to motivate public service and techniciane and entrepreneurs. Some other areas in which more have to be made are machnized fishing craft, development of infrastructure, handling and transportation facilities, fish forecaste and oceanographic and fisheries research. For the purpose of agaculture and rearing of small specific nutrition studies are necessary. fish, More production is possible through mariculture. A special studies are required on fishbehaviour and fish diseases in the coastal zone.

Monitoring of physical data should be looked into intenisively. For example oxidation-reduction potential of the bottom silt, Ph of sea water, solinity, trace metals, light penetration, dissolved oxygen and major ions should be

regularly determined at the surface and at the bottom. Chemical trace element analysis is important for pollution as well as intrition studies. State dams have to be enacted for pollution control, for industrial city effluents as well **a** 5 against waste discharge by ships. Estuarine hydrography has to be studied in most of the esturies for planning esturing fishery development. The quality of river water can be optimised through contralled organic pollution (with DDT or or radioactive polletion within safe limits) and with PCB planne**d** points of entry of sewage and treated ind strial Planner should thinnk about planning nuclear water. energy plants or oil refineries on ofshore on barren islands In order to avoid pollution of populated coastal area.

Beside control of pollution, the presservation of the ecosystem is essential. The beaches have to be preserved an kept clear and safe. The seashare must provide for useful infrastructure anđ essential services like harbours, sheds, wet basins, marine sprots and acquaculture, boat scenic view. Any reclaimed land must not be put but to uses like setting up shops and factories, that could be place. Stability of aquatic environment further inland. 15 determined by the diversity and abundence of animal species. Intimate knowledge of food chain structure is needed for the efficnet management of coastal waters where most production occurs.

India will have to make a such greater effort toward accomplishing each of the above plane of work. So that a new

era of exploration, exploitation and betterment of our vast coastral resources will come. These efforts will boost the economic and social development of the country.

#### BIBLIOGRAPHY

- Agrawal, A.N, <u>India</u>: <u>Economic Infermation Year</u> <u>Book</u>, 1987-88.
- A comprehensive plan for the Global Investigation of pollution in the Marine Environment and Baseline study Guideline, <u>I Q C technical series</u> 14, <u>UNESCO</u>, (Paris 1976) P 42.
- Ashok, K. Dutta, <u>India, Resource Potentionlities</u> & Planning, 1974.
- Annual Report: Department of Occan Development. 1985-86.
- 5. Brathz, J.F., Ed. <u>Coastal Zone Management</u> : <u>Multipule use with Conservation</u>. (New York, 1972).
- Beer Tom, <u>Environmental</u> <u>Oceanography</u>: <u>An</u> <u>introduction</u> to the <u>behaviour of coastal</u> <u>waters</u>. (Oxfored, 1983).
- 7. Bird, E.C.F., <u>Coasts</u>, (London, 1969).
- 8. Barbour, M.G. Coastal ecology: (Berkley, 1973).
- 9. Barnes, R.S.K., Ed. "Coastline: A contribution to our understanding of its ecology and physiography in relation to Land-use, management and the pressures to which it is subject". (London; John Wiley, 1977).
- Blunden, J, <u>Mineral Resources & Their Management</u>, (London, 1985).
- 11. Bastwick, H.K., The Water's Edge: Critical Problem of the coastal zone (London, 1972).

- 12. Bruun, P., Beach erosion and coastal protection. In Fairbridge, R.W (Ed), <u>The encyclopedia of geomorphology</u> (New York, 1968).
- Burman, Shibdas, "Ocean dumping of nuclear wastes". <u>Man</u>
   <u>& Development</u>. 9 (1); Mar 87; 132-94.
- 14. Brahtz. J.F. (Ed), <u>Coastal Zone Management: Multiple use</u> with Consevation (New York, 1972).
- 15. Bird, E.C.E., <u>An Introduction to systematic</u> Geomorphology <u>Vol-4. (London. 1969)</u>.
- 16. Conference On Tools For Cloastal Zone Management (Washington) 1972. <u>Proceedings : Washington Marine</u> <u>Technology Society</u>, 1972.
- 17. Clark, John. R. <u>Coastal ecosystem management:</u> <u>A</u> <u>technical manual for the conservation of coastal</u> <u>zone resources</u>. (New York, 1977).
- 18. Conference of Non-Governmental Organisation Working on Environmental Protection 11-13, March 1982, New Delhi Report, Delhi, Environmental Service Group, Pub. 1982.
- 19. Committee for recomending legislative measures and ensuring environmental protection report. (India, 1980).
- 20. Davies, J.L., <u>Geographical Variation in coastal</u> <u>development</u>. Ed. by K.M., Clayton, (Edinburg, 1972).
- 21. Davis, Richard. A, <u>Oceanography:</u> An introduction to the marine environment (Dubnque, 1986).
- Dyer, Keith. R, <u>Coastal and esturine Sediment dynamics</u>, (Chichester, 1986).

- 23. Diskshit, K.R., <u>Geography of Guiarat</u> (Delhi, NBT, 1970).
- 24. Donglas, N.J., (Ed), <u>Maritime Policy and the coastal</u> <u>community</u>, (New Haven, 1965) P. 20.
- 25. Dutta, A.K (Ed). <u>India Resources Potentialities and</u> <u>Planning</u>, (New Delhi, 1975).
- 26. Duda, A.N., "Municipal point source and agricultural non-point source contributios to coastal eutrophication", <u>Water Resource Bulletin</u>. 1982, No. 18, P. 397-407
- 27. Dwivedi, S.N. and Sriramamurthy, K.B., "Oil Pollution and its Consequences with special reference to Bombay coast", (Cochin, 1979).
- 28. Dwivedi, S.N, & Jasanto. V, "Oli pollution along Gujarat Coast and its possible Sources", <u>Mahasagar</u> Vol 7, 1974, No. 162. P. 90.
- 29. Desai, B.N., & Nair, "Comparative account on Zooplankton in polluted and unpolluted esturies of Gujarat"., <u>Mahasagar</u>, 16 (3) 1983, P (281-291).
- 30. Desouza. S.N. & Reddy C.V.G., "Dissolved Inorganic Phosphorous and Nitogenous Compounds in the sediments off Bombay and Gulf of Kutch". <u>Mahasagar</u>, 12 (41), 1979 P. 213-218.
- 31. F.A.O., <u>Year Book of Fishing Statistics</u>: Catch & Landings 1986, Vol 42.
- 32. Greenwood, B and Davis, R.A., (Ed). <u>Hydrodynamics and</u> <u>Sedimentation in Wavedominated Coastal Environments.</u>, (Amsterdam, 1984).

- 33. Guilcher (Andre), <u>Coastal and Submarine morphology</u>, Tr By sparks, B.W., (London, Methuen, 1958).
- 34. Greighton, A & Charlee, L.D. (Ed), <u>The Gelogy of</u> <u>Continental Marigins</u> (New york, 1974)
- 35. Gujarat, State Gazatters.
- 36. Gujarat: <u>Statistical Outline</u>, Burean of Economics and Statistics, (Gandhinagar, 1987).
- 37. Horikawa, K, <u>Coastal engineering</u>; <u>An introduction to</u> <u>ocean engineering</u>, (Tokyo, 1978).
- 38. Helkoff, J.N., <u>Coastal resources management:</u> <u>Institutions and programmes</u>, (Ann Arbor, 1977).
- 39. Indian Minerals Year-Book, 1986, Indian Burean of Mines, Nagpur.
- 40. Indian National Environmental Engineering Research Institute, Annual Report 1985-86.
- 41. India: Department of Environment, Annual Report 1987.
- Johns, B, (Ed). <u>Physical Oceanography of coastal and</u> <u>Shelf Seas.</u>, (Amsterdam, 1983).
- 43. James, W and Head, P.C. "The Discharge of Nutrients from Esturies and Effect on Primary Productivity". <u>Fishing News</u>, 1972, P. 624.
- 44. King, C.A.M., (Ed) Beaches and Coasts, (London, 1972).
- Ketchum, B.H, (Ed) <u>Water's edge: Critical problem of</u>
   <u>the coastal zone</u>, (Cambridge, 1972).
- 46. Lewis, J.R., Ecology of rocky shores, (London, 1971).

- 47. Mitchell, J.K., "Coastal management Since 1980: The U.S. experience and its relevance for other countries", <u>Ocean Year Book</u>, (Chicago, 1986), P-319-345.
- 48. Mero, J.L, <u>The Mineral Resources of the sea</u>, (New York, 1965).
- 49. National Seminar on protection of marine environment and related ecosystem at NIO, Goa, Nov 1979, Vol 1, Report India: Department of Science and Technology.
- 50. Officer, C.B., <u>Physical Occanography of esturies and</u> <u>associated coastal waters</u>, (New York, 1976).
- 51. Pethich, John. <u>Introduction to Coastal Geomorphology</u> (London, 1984).
- 52. Price, J.H. etc, (Ed), <u>Shore environment</u>, V-i (London, 1980).
- 53. Perspective Plan of Gujarat (andhinagar, 1986).
- 54. Powell, J.N, "Approach to Resource Management". <u>An</u> <u>Introduction for Australian Studies</u>, 1980.
- 55. Pollution Control Hand book, 1987.
- 56. Ranwell, D.S. <u>Ecology of salt marshes and sand dunes</u>, (London, 1972).
- 57. Repetto, R. (Ed) <u>Global Possible: Resource, development</u> and the new country, 1985.
- 58. Rao. T.S.S. & parulekar, A.H, "Biological monitoring for conservation of marine living resources along the Indian coast-an uneasy experience", <u>Mahasagar</u>, 18 (2),1985, P. 249-255.

- 59. "Symposium On Sea Water Quality Demands"., Proceedings, Bombay; Naval Chemical and Matallurgical Laboratory. (Bombay, 1985).
- 60. Shapard, F.P, <u>Geological Oceanography Evolution of coasts.</u> <u>continental margins.</u> and <u>the deep-sea</u> floor. (London, 1978).
- 51 Stoddart, D.R., and Mauric (Yonge), (Ed), <u>Symposium</u> on <u>Regional Variation in Indian Ocean Coral Reef</u>, (London, 1970).
- 62. Suess, E and Thiede, J, (Ed), <u>Coastal</u> <u>uwelling</u>: <u>its</u> <u>sediments</u> <u>record</u>, (New York, 1983).
- 63. Steers, J.A, (Ed), <u>Applied Coastal Geomorphology</u>., (Machmillan, 1971).
- 64. Steers, J.A. Coasts and Beaches, (Edinburgh, 1969).
- 65. Shepard, F.P and Wanless, H.R. <u>Our changing coastline</u>, (New York, 1971).
- 66. Setty, M.G.A. & Padmanabhan (1981), <u>Future of Ocean</u> <u>Resources: The next 25 Years</u> J.S.I.R. 40, 701-708.
- 67. Soderbaum, Peter. "Environmental management: A nontraditional approach". <u>Journal of Economic Issues</u>.
   21 (1); Mar 87; 139-66.
- 68. Times of India Directory & Year Book 1987.
- 69. V. Josanto & Sarwa. R.V., "Coastal Circulation off Bombay in relation to waste water Disposal, <u>Mahasagar</u> 18 (2), 1985, P. 333-345.
- 70. World Conservation Strategy 1980: International Union for Conservation of Nature and Natural

Resource. UNEP, Nalrobi.

- 71. Yusuf Ahmad, <u>Integrated Physical</u>, <u>socio-economic &</u> <u>environmental planning</u>. (Delhi, 1988).
- 72. Zenkovich, V.p., <u>Processes of Coastal Development</u>, Ed. by J.A. Steers, (Edinburg, 1967).
- 73. Zingde. M.D. & Sharme. P, "Phycio-Chemical Investigation in Auranga River Estury (Gujarat)", <u>Mahasagar</u>, MIO 18 (2), 1985, P. 307-321.

